# arXiv:2504.02993v1 [eess.SY] 3 Apr 2025

# Route Recommendations for Traffic Management Under Learned Partial Driver Compliance

Heeseung Bang<sup>1\*</sup>, *Member, IEEE*, Jung-Hoon Cho<sup>2\*</sup>, *Graduate Student Member, IEEE*, Cathy Wu<sup>2</sup>, *Member, IEEE*, and Andreas A. Malikopoulos<sup>1</sup>, *Senior Member, IEEE* 

Abstract-In this paper, we aim to mitigate congestion in traffic management systems by guiding travelers along system-optimal (SO) routes. However, we recognize that most theoretical approaches assume perfect driver compliance, which often does not reflect reality, as drivers tend to deviate from recommendations to fulfill their personal objectives. Therefore, we propose a route recommendation framework that explicitly learns partial driver compliance and optimizes traffic flow under realistic adherence. We first compute an SO edge flow through flow optimization techniques. Next, we train a compliance model based on historical driver decisions to capture individual responses to our recommendations. Finally, we formulate a stochastic optimization problem that minimizes the gap between the target SO flow and the realized flow under conditions of imperfect adherence. Our simulations conducted on a grid network reveal that our approach significantly reduces travel time compared to baseline strategies, demonstrating the practical advantage of incorporating learned compliance into traffic management.

### I. INTRODUCTION

Traffic congestion remains a critical challenge in largescale transportation networks [1], imposing substantial economic [2], environmental [3], and social costs [4], [5]. Despite significant investments in transportation infrastructure and advances in traffic management systems, the efficient utilization of existing road networks remains constrained by the complex interaction between systemlevel optimization and individual driver behavior. Common approaches, such as dynamic traffic assignment, are fundamentally rooted in system-level optimization and frequently assume perfect driver compliance or simplified behavior models [6]. For instance, modern navigation tools typically offer routes based on individual travel time minimization. However, this self-focused behavior can amplify congestion and deviate significantly from the system optimal (SO) distribution, which minimizes total network travel time by coordinating route choices.

While many theoretical models compute SO flows, their effectiveness hinges on full driver compliance—an assumption rarely met in practice. Real drivers often deviate to fulfill personal objectives such as shorter travel times, lower tolls, or route familiarity. This gap between theoretical SO assignments and real-world decision-making underscores the need for strategies that accommodate partial driver adherence. Recent research has begun exploring the middle ground between these approaches.

For instance, congestion-aware routing in autonomous mobility-on-demand systems uses dynamic programming or model predictive control to balance route assignments and rebalancing tasks [7]-[10]. More recently, reinforcement learning techniques have been introduced to address route guidance under varying degrees of compliance or uncertain traffic conditions [11]–[13]. While these studies take important steps toward adaptive routing, many either investigate incentive programs to promote desired behavior [14] or how route recommendations might influence driver behavior to improve system-level outcomes [15]. However, these efforts typically make simplistic assumptions about driver compliance, treating it as either deterministic or governed by basic probability distributions that fail to capture the nuanced decision-making processes of actual drivers [16]-[18], while it depends on numerous factors, including perceived recommendation credibility, detour magnitude, traffic conditions, and individual preferences.

In this paper, we introduce a route recommendation framework that bridges the gap between system-optimal traffic assignment and practical implementation by explicitly modeling and learning driver compliance patterns. Our approach first computes the macroscopic flow distribution that optimizes overall system performance. Rather than assuming perfect compliance, we use empirical data to learn how drivers respond to different types of route recommendations. This learned compliance model informs a stochastic optimization problem to minimize the discrepancy between system-optimal flow and expected flow resulting from driver responses to our recommendations.

The contributions of our paper are multifaceted and significant to the domain of traffic management. First, we present a mathematical formulation for complianceaware route recommendations that effectively bridges the gap between system optimization and behavioral realities. Second, we introduce a data-driven approach for modeling driver compliance patterns, which enhances our understanding of individual driver behavior. Additionally, we develop a stochastic optimization framework that accommodates the inherent uncertainty in driver responses, thereby improving the robustness of our recommendations.

This research was supported in part by NSF under Grants CNS-2401007, CMMI-2348381, IIS-2415478, CNS-2149548, and in part by MathWorks.

<sup>\*</sup> Equal contribution

<sup>&</sup>lt;sup>1</sup> Heeseung Bang and Andreas Malikopoulos are with the School of Civil and Environmental Engineering, Cornell University, Ithaca, NY 14850, USA. email: {h.bang,amaliko}@cornell.edu

<sup>&</sup>lt;sup>2</sup> Jung-Hoon Cho and Cathy Wu are with the Department of Civil and Environmental Engineering, Massachusetts Institute of Technology, Cambridge, MA 02142, USA. email: {jhooncho,cathywu}@mit.edu

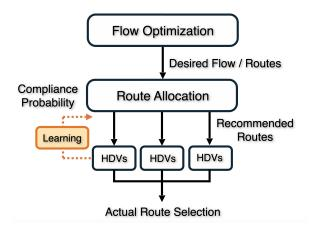


Fig. 1: System-optimal route recommendation framework under partial driver compliance.

Furthermore, we provide numerical evidence demonstrating the efficacy of our approach across a variety of network configurations and demand scenarios. By directly addressing the critical implementation gap in traffic management, our work offers practical pathways toward more efficient utilization of existing transportation infrastructure. Importantly, we acknowledge the fundamental role of human behavior within complex socio-technical systems [19], ensuring that our recommendations are not only theoretically sound but also practically applicable in real-world contexts.

# **II. SYSTEM ARCHITECTURE**

This section presents our system architecture for compliance-aware route recommendations in traffic network. Figure 1 illustrates the structure of our approach, which incorporates driver compliance behavior and system-optimal flow into the recommendation process. The framework consists of several interconnected components that work together to generate route recommendations that balance system-level efficiency with the realities of driver behavior.

The framework begins with a flow optimization component that computes the system-optimal flow distribution across the road network. This optimization takes as input the network topology, travel demand rates, and road characteristics to determine the theoretical flow pattern that would minimize total system travel time if all drivers followed assigned routes perfectly. The resulting optimal flow, however, may not be directly implementable due to the unexpected route selections of individual drivers. To resolve this challenge, we use machine learning to predict how drivers actually respond to route suggestions from historical driving data. The learning model would handle contextual features such as trip characteristics and traffic conditions, and eventually, allows us to anticipate drivers' behavior.

The route recommendation component represents the core of our framework, where system-optimal flows meet behavioral realities. This component takes as input

both the desired system-optimal flow pattern and the learned compliance models to generate personalized route recommendations for individual drivers. By formulating a stochastic optimization problem that minimizes the discrepancy between the system-optimal state and the expected state resulting from driver decisions, this component produces recommendations that are both aligned with system-level objectives and cognizant of actual driver behavior patterns.

To this end, we provide a formal mathematical formulation of each component of this framework, beginning with the problem of computing system-optimal flows and then proceeding to the compliance modeling and route recommendation components that form the core of our contribution.

### **III. PROBLEM FORMULATION**

Consider a traffic network given by a directed graph  $\mathcal{G} = (\mathcal{V}, \mathcal{E})$  where  $\mathcal{V} \subset \mathbb{N}$  is a set of nodes representing intersections (or junction points) and  $\mathcal{E} \subset \mathbb{N}$  is a set of edges representing roads. Let  $\mathcal{M} \subset \mathbb{N}$  denote a set of travel demands, where each travel demand  $m \in \mathcal{M}$  is characterized by an origin node  $o_m \in \mathcal{V}$ , a destination node  $d_m \in \mathcal{V}$ , and a demand rate  $\alpha_m \in \mathbb{R}_{\geq 0}$ , representing the number of travelers per unit of time. For each travel demand  $m \in \mathcal{M}$ , we consider a set of possible paths  $\mathcal{P}_m$ , where each path  $p \in \mathcal{P}_m$  is a sequence of connected edges from origin  $o_m$  to destination  $d_m$ . We denote the union of all path sets as  $\mathcal{P} = \bigcup_{m \in \mathcal{M}} \mathcal{P}_m$ .

### A. Flow optimization

The vehicle flow on each path  $p \in \mathcal{P}_m$  is denoted by  $x_p \in \mathbb{R}_{\geq 0}$ , and the vehicle flow  $x_e$  on each edge  $e \in \mathcal{E}$  can be derived from the path flows, i.e.,

$$x_e = \sum_{m \in \mathcal{M}} \sum_{p \in \mathcal{P}_m} x_p \cdot \mathbb{I}(e \in p), \tag{1}$$

where  $\mathbb{I}(e \in p)$  is an indicator function that yields 1 if edge e is part of path p and 0 otherwise.

To capture the relationship between traffic flow and travel time, we employ the widely-used Bureau of Public Roads (BPR) latency function [20]. The travel time on the road  $e \in \mathcal{E}$  with flow  $x_e$  is given by

$$t_e(x_e) = t_e^0 \left( 1 + 0.15 \left( \frac{x_e}{\gamma_e} \right)^4 \right), \tag{2}$$

where  $t_e^0 \in \mathbb{R}_{>0}$  is the free-flow travel time and  $\gamma_e \in \mathbb{R}_{>0}$  is capacity of the road  $e \in \mathcal{E}$ . This function captures the non-linear relationship between traffic flow and congestion, where travel time increases more rapidly as flow approaches and exceeds capacity. Next, we formulate vehicle-flow optimization problem.

**Problem 1** (Flow-based routing). We aim to find the systemoptimal vehicle flow distribution by solving the following optimization problem:

$$\min_{\mathbf{x}} J(\mathbf{x}) = \sum_{e \in \mathcal{E}} \left\{ t_e(x_e) \cdot x_e \right\}$$
s.t. 
$$\sum_{p \in \mathcal{P}_m} x_p = \alpha_m, \ \forall m \in \mathcal{M}, \qquad (3)$$

$$x_p \ge 0, \ \forall p \in \mathcal{P},$$

where  $\mathbf{x} = (x_p)_{p \in \mathcal{P}}$  is the vector of all path flows.

The objective function  $J(\mathbf{x})$  represents the total system travel time, and minimizing this function yields the systemoptimal flow distribution. The first constraint ensures that the total flow across all paths for each travel demand  $m \in \mathcal{M}$ satisfies the demand rate  $\alpha_m$ , while the second constraint enforces non-negative flows. This formulation provides the theoretical optimal flow pattern that would minimize overall system congestion. However, achieving this optimal flow in practice requires addressing driver compliance behaviors, which will be the focus of the following sections.

# B. Compliance Probability Estimation

To model driver compliance with route recommendations, we utilize a data-driven approach based on historical observations. Let  $\mathcal{D} = \{(z_n, p_n^r, y_n)\}_{n=1}^{\mathbf{N}}$  denote a dataset of **N** past observations, where  $z_n \in \mathbb{R}^d$  is a feature vector describing the *n*-th travel scenario and the corresponding traveler and  $p_n^r$  is recommended path selected from the candidate path set  $\mathcal{P}_n$ , where  $|\mathcal{P}_n| > 2$ . The feature vector  $z_n$  typically includes information such as the traveler's origin and destination, demographic characteristics, and other contextual factors that travelers have consented to share with the system operator. The label  $y_n \in \{0, 1\}$  indicates whether the traveler complied (1) or deviated (0) from the recommended path during that observation.

Using this dataset, we employ a supervised-learning approach to estimate a function  $\phi : \mathbb{R}^{d+1} \to [0,1]$  that predicts the probability of compliance given the features z and recommend path  $p^{\mathrm{r}}$ . Formally, the goal is to solve

$$\hat{\phi} = \underset{\phi \in \Phi}{\operatorname{arg\,min}} \frac{1}{\mathbf{N}} \sum_{n=1}^{\mathbf{N}} \ell(y_n, \, \phi(z_n, p_n^{\mathrm{r}})), \tag{4}$$

where  $\ell(\cdot, \cdot)$  is a loss function (e.g., cross-entropy), and  $\Phi$  is a class of permissible predictors. The learned predictor  $\hat{\phi}$  then outputs a compliance probability in [0, 1] for any new scenario z and recommended path  $p^{\rm r}$ .

A Random Forest [21] is a popular choice for the function class  $\Phi$  due to its robustness and ability to capture complex relationships in the data. The Random Forest is an ensemble of T decision trees, each grown by recursively partitioning the feature space into leaf nodes. The *t*-th decision tree produces an estimated probability  $h_t(z, p^r)$  of compliance, often computed by the fraction of training samples labeled  $y_n = 1$  in the leaf node where the input *z* and  $p^r$  land. The final prediction is the average of the individual trees' probabilities:

$$\hat{\phi}(z, p^{\mathrm{r}}) = \frac{1}{T} \sum_{t=1}^{T} h_t(z, p^{\mathrm{r}}).$$
 (5)

After training, the model provides, for each new feature vector z and recommended path  $p^{r}$ , a probability  $\hat{\phi}(z, p^{r}) \in [0, 1]$  that quantifies the estimated likelihood of compliance.

# C. Route Recommendation

For each traveler  $n \in \mathcal{N}$ , we define a compliance probability function  $\phi_n(p \mid p_n^r)$  that represents the probability of traveler *n* choosing path *p* when recommended path  $p_n^r$ . In practice, however, the probability of a traveler choosing an alternative option (i.e.,  $p \neq p_n^r$ ) cannot be directly estimated because such events are not explicitly observed in the training data. Consequently, we assume that if a traveler does not follow the recommended path, the probability of selecting any one of the unrecommended options is uniform across all alternatives. This can be modeled as

$$\phi_n\left(p \mid p_n^{\mathrm{r}}, z_n\right) = \begin{cases} \hat{\phi}_n\left(z_n, p_n^{\mathrm{r}}\right), & \text{if } p = p_n^{\mathrm{r}}, \\ \frac{1 - \hat{\phi}(z_n, p_n^{\mathrm{r}})}{|\mathcal{P}_n| - 1}, & \text{if } p \neq p_n^{\mathrm{r}}. \end{cases}$$
(6)

For simplicity of notation, we write  $\phi_n(p \mid p_n^r)$  instead of  $\phi_n(p \mid p_n^r, z_n)$ , with the understanding that this probability may still depend on the underlying features  $z_n$ .

To translate the system-optimal flow  $x_e^*$  on each road  $e \in \mathcal{E}$  into a particular measure, we apply Little's Law [22] to approximate the number of vehicles  $L_e^*$  occupying the road e:

$$L_e^* = x_e^* \cdot t_e(x_e^*), \quad \forall e \in \mathcal{E}, \tag{7}$$

where  $t_e(x_e^*)$  is the average travel time on edge e as given by the BPR function in (2). This equation captures the steady-state relationship between vehicle flow and travel time on each edge.

Given the system-optimal occupancy  $L_e^*$  and our compliance probability model, we formulate a route recommendation problem that aims to minimize the discrepancy between the desired system-optimal occupancy and the expected occupancy resulting from drivers' decision:

**Problem 2** (Route Allocation). *The route allocation problem is formulated as follows:* 

$$\min_{\{p_n^{\mathbf{r}}\}} \sum_{e} \left| L_e^* - \sum_{n} \sum_{p} \phi_n(p|p_n^{\mathbf{r}}) \cdot \mathbb{I}(e \in p) \right|.$$
(8)

Problem 2 seeks the set of route recommendations  $\{p_n^r\}$  that minimizes the squared difference between the systemoptimal occupancy and the expected actual occupancy across all network edges while accounting for probabilistic compliance behavior.

### **IV. SOLUTION APPROACH AND SIMULATIONS**

This section provides the solution approaches for each component of our framework and evaluates their performance through numerical simulations. We first present the computational methods used to solve the vehicleflow optimization problem and describe our implementation and analysis of the machine learning pipeline for compliance probability estimation. We then explain the integer programming solution approach for the route recommendation problem and evaluate our framework with comparative scenarios.

# A. Network and Data

The traffic network is given by a directed graph  $\mathcal{G} = (\mathcal{V}, \mathcal{E})$ , as defined above. In the simulation examples, the graph  $\mathcal{G}$  is chosen to be a grid with  $R \times C$  nodes, although any directed network can be employed in principle. Each road  $e \in \mathcal{E}$  is assigned a length  $\ell_e \in \mathbb{R}_{\geq 0}$ , capacity  $u_e \in \mathbb{R}_{\geq 0}$ , risk  $r_e \in [0, 1]$ , and toll  $c_e \in \mathbb{R}_{\geq 0}$ . The free-flow travel time on e is  $t_{0,e} \in \mathbb{R}_{\geq 0}$ , and a maximum travel time  $t_e^{\max} \in \mathbb{R}_{\geq 0}$  is included for normalization. The function  $t_e(x_e)$  follows the common BPR form so that increased flow  $x_e$  raises the travel time on edge e.

To model individual route choices, each demand  $m \in \mathcal{M}$  can be decomposed into discrete travelers or agents who share the same origin  $o_m$  and destination  $d_m$ . Each traveler i (of type m) has a cost function that includes road risk, travel time, and toll components. In addition, the cost model incorporates an adherence term linked to a recommended path and can include incentives offered to reduce monetary burdens. Specifically, the total cost of a path p for traveler i is

$$J_{p,i} = \sum_{e \in p} \left( \theta_{1,i} \, r_e + \theta_{2,i} \, \frac{t_e(x_e)}{t_e^{\max}} + \theta_{3,i} \, c_e \right) + \theta_{4,i} \, \mathbb{I}\{p \neq p^{\mathrm{r}}\}.$$
(9)

The notation  $\theta_{1,i}$ ,  $\theta_{2,i}$ ,  $\theta_{3,i}$ , and  $\theta_{4,i}$  reflects the traveler's preferences regarding road risk, time, monetary costs, and adherence to the recommended path, respectively.  $\mathbb{I}\{p \neq p^r\}$  is an indicator function that adds an adherence-related penalty if the traveler deviates from the recommended path.

In the numerical studies, these preference weights arise from latent parameters sampled according to each traveler's personal or demographic characteristics. After normalization of the latent parameters, the resulting weights capture, for instance, a high or low tolerance for risk and a strong or weak sensitivity to travel time. The choice of the final path follows a Boltzmann (softmax) rule, where the probability of selecting path p from a finite set of candidates is proportional to  $\exp(-\lambda J_{p,i})$  for a rationality parameter  $\lambda > 0$ . This probabilistic selection allows for realistic variability in route choices, rather than assigning all travelers to their absolute minimum-cost path.

The simulation proceeds by generating the underlying base flow on each road (possibly as a fraction of capacity), assigning a recommended path  $p^{r}$  for each traveler, and then sampling the traveler's final path according to the softmax probabilities. Once all travelers have selected paths, the corresponding flows are tallied to update  $x_e$ . The primary outputs, stored in data files, are the traveler-level decisions (e.g., compliance rates, chosen paths, cost components)

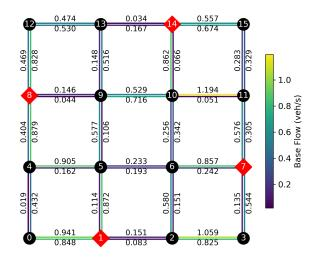


Fig. 2: Example  $4 \times 4$  grid traffic network and its initial (base) flow distribution. Nodes marked as red diamonds serve as designated origins and destinations. Each edge label indicates the base flow rate.

and the resulting edge-level flows. Both full compliance and partial compliance are tracked, the latter measured by comparing the overlap of the recommended path with the traveler's chosen path.

# B. Flow optimization

For the flow optimization, we utilize a  $4 \times 4$  grid network with a randomly generated base flow as illustrated in Fig. 2. This network represents a simplified urban road network. We selected four nodes (1, 7, 8, 14) to be origins and destinations with 12 distinct Origin-Destination (OD) pairs. Each OD pair has a travel demand of 0.33 vehicles per second (1200 vehicles per hour), which is moderate traffic conditions in urban environments. To account for the existing base flows in the network, we modify the objective function to become  $J(\mathbf{x}) = \sum_{e \in \mathcal{E}} \{t_e(x_e + f_e) \cdot x_e\}$  where  $f_e$  represents the base flow on edge  $e \in \mathcal{E}$ . Then, we solve Problem 1 using sequential least squares programming in SciPy [23].

# C. Learning Compliance Probability

We collected data over 200 days, each containing records of driver recommendations and subsequent route choices. We partitioned this dataset into three subsets—training (60%), validation (20%), and evaluation (20%)—ensuring adequate representation of various origins, destinations, and route attributes in each split. A random forest regressor was trained on the 60% training portion and tuned using the 20% validation set. Finally, we evaluated its performance on the remaining 20% of data.

The random forest takes features such as the driver's origin, destination, and relevant route attributes (e.g., route length) and outputs the probability of compliance with a recommended route. Figure 3 illustrates the model's performance on an unseen set by plotting actual compliance probabilities against the predicted values. The clustered

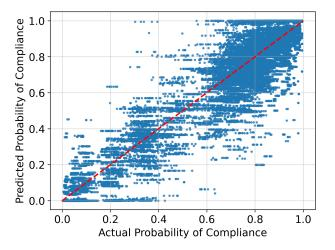


Fig. 3: Comparison of the model's predicted compliance probabilities against actual observations, illustrating the strong alignment of predictions near the diagonal and indicating robust predictive accuracy.

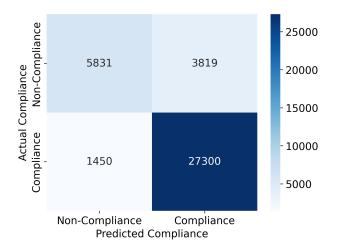


Fig. 4: Confusion matrix for the compliance prediction model. The dominance of diagonal entries underscores that the model is reliably predicting compliance behavior.

points around the diagonal line indicate that the predictions align well with the actual probability of compliance, suggesting that the learned model effectively captures the underlying decision-making patterns of travelers. Figure 4 shows the result of the compliance prediction model. Numerically, the model achieves approximately 86.28% overall accuracy. This predictive accuracy is crucial for our subsequent route recommendation process, as it enables us to account for partial compliance in optimizing system-level traffic flows.

# D. Route Recommendation

We reduce Problem 2 to an integer programming (IP) problem that determines which route to recommend to each driver. Let K be the number of possible path for each driver, i.e.,  $\mathcal{P}_n = \{p^1, \ldots, p^K\}$ , and  $b_n^k \in \{0, 1\}$  denote a binary variable indicating whether or not the k-th path for driver

n is recommended, i.e.,  $b_n^k = 1$  if  $p^k$  is recommended and  $b_n^k = 0$  otherwise.

**Problem 3** (Integer Programming). *Problem 2 can be reformulated as the following integer program:* 

$$\min_{\{b_n^k\}} \sum_{e} \left| L_e^* - \sum_{n} \sum_{p} \sum_{k} b_n^k \cdot \hat{\phi}_n(p|p^k) \cdot \mathbb{I}(e \in p) \right| \quad (10)$$
s.t. 
$$\sum_{p^k \in \mathcal{P}_n} b_n^k = 1, \ \forall n \in \mathcal{N}.$$

The constraint ensures that exactly one route is recommended to each driver. We employ the learned compliance model  $\hat{\phi}_n$  since the true compliance behavior is generally unobservable in practical settings. This integer programming problem can be solved using established offthe-shelf solvers such as Solving Constraint Integer Programs (SCIP) [24] or Gurobi [25].

To evaluate the efficacy of our framework, we examine several comparative scenarios: 1) Perfect Compliance: In the ideal case, drivers perfectly follow recommended routes. This is modeled by setting  $\phi_n(p|p^k) = 1$  if  $p = p^k$ and  $\phi_n(p|p^k) = 0$  otherwise. 2) Known Compliance: In case drivers partially comply with the recommendations, the recommender system must account for drivers' compliance patterns. We first consider the case where compliance behavior  $\phi_n(p|p^k)$  is exactly known to the system operator. 3) Learned Compliance: Our proposed approach considers compliance behavior to be unknown, and hence, utilizes learning to estimate compliance patterns  $\hat{\phi}_n(p|p^k)$ . 4) Naive Recommender: Next, we consider a baseline where the system assumes perfect compliance, whereas actual drivers partially follow recommendations. In fact, this would yield the same results as applying solutions from Perfect Compliance in reality. 5) Selfish Routing: Finally, we consider the most basic scenario where the drivers independently select routes to minimize their own travel times without following system recommendations. In the following subsection, we compare the performance of our approach with all the other scenarios.

# E. Results

Given the system-optimal flow  $f_e^*$  on each edge, we derived the desired number of vehicles  $L_e^*$  that should occupy each road segment using Little's Law and then solved Problem 3 to determine the optimal route recommendations considering drivers' compliance patterns. Figure 5 illustrates the comparative performance of different route recommendation strategies. The results demonstrate that our compliance-aware recommendation approach consistently outperforms the naive recommender system that assumes perfect adherence. This performance advantage resulted from our framework's ability to anticipate and account for realistic drivers' behavior. As expected, the known compliance scenario, where exact compliance probabilities are given to the system operator, serves as a theoretical lower bound for system travel time.

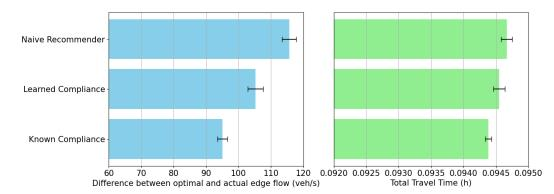


Fig. 5: Comparison of different route recommendation strategies under different levels of compliance information. The left panel shows the sum of deviation from the system-optimal flow in all edges, while the right panel illustrates total travel time. Lower values indicate better performance.

TABLE I: Performance comparison of various recommendation strategies (Mean  $\pm$  Standard Deviation, **bold**: our approach)

Scenario	Obj. Value	Flow Diff. (Optimal - Actual)	<b>Total Travel Time</b>
Perfect Compliance	$13.84 \pm 0.00$	$13.84 \pm 0.00$	$0.0922 \pm 0.0000$
Known Compliance	$78.23 \pm 0.66$	$95.02 \pm 1.59$	$0.0944 \pm 0.0000$
Learned Compliance	$52.61~\pm~2.96$	$105.20 \pm 2.44$	$0.0945 \pm 0.0001$
Naive Recommender	$13.84 \pm 0.00$	$115.63 \pm 2.21$	$0.0947 \pm 0.0001$
Selfish Routing	N/A	$912.40 \pm 12.01$	$0.1631\pm0.0046$

Table I provides a comprehensive numerical comparison across all five scenarios: perfect adherence, known behavior, learned behavior (our approach), naive recommender, and selfish routing. Our method is highlighted in bold within the table to facilitate direct comparison. The results reveal that, on average, the travel time achieved by our learned compliance approach exhibits only a 2% gap from the perfect compliance scenario and 0.1% gap from the known compliance case. While the performance improvement over the naive recommender appears modest at 0.2%in this particular network configuration, we anticipate that this advantage would become substantially larger in more complex networks and under more heterogeneous driver compliance patterns. Furthermore, all recommendation strategies significantly outperform the selfish routing scenario, confirming the potential system-level benefits of intelligent route recommendations.

# V. CONCLUDING REMARKS

In this paper, we presented a new framework for route recommendations that explicitly addresses the gap between system-optimal traffic management and driver compliance behavior. By integrating a data-driven compliance model into a stochastic optimization problem, our approach aligns recommended flows with observed decision patterns, thereby narrowing the discrepancy between theoretical and actual traffic distributions. Numerical simulations on a grid network demonstrated the framework's ability to reduce travel time compared to both naive route assignment and selfish routing baselines.

Several directions remain open for future research. First, the compliance model can adopt a more sophisticated compliance model, such as non-uniform deviations or context-dependent adherence, to accurately predict probabilities of compliance. Second, integrating multimodal transportation choices—e.g., shared mobility or public transit—could extend the applicability of the framework to diverse urban mobility ecosystems. Third, exploring incentive or persuasion mechanisms alongside the learned compliance model may further encourage drivers to follow globally beneficial routes. Ultimately, this framework offers a robust and practical pathway for improving traffic congestion management in large-scale transportation systems.

### REFERENCES

- I. V. Chremos and A. A. Malikopoulos, "Social resource allocation in a mobility system with connected and automated vehicles: A mechanism design problem," in *Proceedings of the 59th IEEE Conference on Decision and Control (CDC)*, 2020, 2020, pp. 2642–2647.
- [2] R. Arnott and K. Small, "The economics of traffic congestion," *American scientist*, vol. 82, no. 5, pp. 446–455, 1994.
- [3] A. T. Chin, "Containing air pollution and traffic congestion: transport policy and the environment in singapore," *Atmospheric Environment*, vol. 30, no. 5, pp. 787–801, 1996.
- [4] A. A. Walters, "The theory and measurement of private and social cost of highway congestion," *Econometrica: Journal of the Econometric Society*, pp. 676–699, 1961.
- [5] L.-Z. Mao, H.-G. Zhu, and L.-R. Duan, "The social cost of traffic congestion and countermeasures in beijing," in *Sustainable* transportation systems: Plan, design, build, manage, and maintain, 2012, pp. 68–76.
- [6] H. Bang, A. Dave, F. Tzortzoglou, S. Wang, and A. A. Malikopoulos, "On mobility equity and the promise of emerging transportation systems," *IEEE Transactions on Intelligent Transportation Systems*, 2024 (in press).
- [7] M. Salazar, M. Tsao, I. Aguiar, M. Schiffer, and M. Pavone, "A congestion-aware routing scheme for autonomous mobility-on-demand systems," in 2019 18th European Control Conference (ECC). IEEE, 2019, pp. 3040–3046.

- [8] H. Bang, B. Chalaki, and A. A. Malikopoulos, "Combined Optimal Routing and Coordination of Connected and Automated Vehicles," *IEEE Control Systems Letters*, vol. 6, pp. 2749–2754, 2022.
- [9] S. Wollenstein-Betech, A. Houshmand, M. Salazar, M. Pavone, C. G. Cassandras, and I. C. Paschalidis, "Congestion-aware routing and rebalancing of autonomous mobility-on-demand systems in mixed traffic," in 2020 IEEE 23rd International Conference on Intelligent Transportation Systems (ITSC). IEEE, 2020, pp. 1–7.
- [10] H. Bang and A. A. Malikopoulos, "Congestion-aware routing, rebalancing, and charging scheduling for electric autonomous mobility-on-demand system," in *Proceedings of 2022 American Control Conference (ACC)*, 2022, pp. 3152–3157.
- [11] A. Mushtaq, I. U. Haq, M. A. Sarwar, A. Khan, W. Khalil, and M. A. Mughal, "Multi-agent reinforcement learning for traffic flow management of autonomous vehicles," *Sensors*, vol. 23, no. 5, p. 2373, 2023.
- [12] S. Jiang, C. Q. Tran, and M. Keyvan-Ekbatani, "Regional route guidance with realistic compliance patterns: Application of deep reinforcement learning and mpc," *Transportation Research Part C: Emerging Technologies*, vol. 158, p. 104440, 2024.
- [13] H. Yun, E.-J. Kim, S. W. Ham, and D.-K. Kim, "Navigating the non-compliance effects on system optimal route guidance using reinforcement learning," *Transportation Research Part C: Emerging Technologies*, vol. 165, p. 104721, 2024.
- [14] M. U. B. Niazi, J.-H. Cho, M. A. Dahleh, R. Dong, and C. Wu, "Incentive design for eco-driving in urban transportation networks," in 2024 European Control Conference (ECC). IEEE, 2024, pp. 986– 991.
- [15] H. Dia and S. Panwai, "Modelling drivers' compliance and route choice behaviour in response to travel information," *Nonlinear Dynamics*, vol. 49, pp. 493–509, 2007.
- [16] J. Letchner, J. Krumm, and E. Horvitz, "Trip router with individualized preferences (trip): Incorporating personalization into route planning," in AAAI, 2006, pp. 1795–1800.
- [17] S. Bao, B. Yu, Z. Li, E. M. Rask, H. X. Liu, and J. Sayer, "Modeling drivers' route choices and route compliance when interacting with an eco-routing navigation system," *Available at SSRN 4046357*.
- [18] T. Zhou, J.-H. Cho, B. R. Ardabili, H. Tabkhi, and C. Wu, "Expert with clustering: Hierarchical online preference learning framework," in 6th Annual Learning for Dynamics & Control Conference. PMLR, 2024, pp. 707–718.
- [19] I. V. Chremos and A. A. Malikopoulos, "Socioeconomic impact of emerging mobility markets and implementation strategies," in *AI-enabled Technologies for Autonomous and Connected Vehicles*, I. Kolmanovsky, Y. Murphey, and P. Watta, Eds. Springer, 2023.
- [20] U. S. Bureau of Public Roads, *Traffic Assignment Manual for Application with a Large, High Speed Computer*. U. S. Department of Commerce, Bureau of Public Roads, Office of Planning, Urban Planning Division, 1964.
- [21] L. Breiman, "Random forests," *Machine learning*, vol. 45, pp. 5–32, 2001.
- [22] J. D. C. Little, "A Proof for the Queuing Formula: L = (lambda) W," Operations Research, vol. 9, no. 3, pp. 383–387, June 1961.
- [23] P. Virtanen, R. Gommers, T. E. Oliphant, M. Haberland, T. Reddy, D. Cournapeau, E. Burovski, P. Peterson, W. Weckesser, J. Bright, S. J. van der Walt, M. Brett, J. Wilson, K. J. Millman, N. Mayorov, A. R. J. Nelson, E. Jones, R. Kern, E. Larson, C. J. Carey, İ. Polat, Y. Feng, E. W. Moore, J. VanderPlas, D. Laxalde, J. Perktold, R. Cimrman, I. Henriksen, E. A. Quintero, C. R. Harris, A. M. Archibald, A. H. Ribeiro, F. Pedregosa, P. van Mulbregt, and SciPy 1.0 Contributors, "SciPy 1.0: Fundamental Algorithms for Scientific Computing in Python," *Nature Methods*, vol. 17, pp. 261–272, 2020.
- [24] S. Bolusani, M. Besançon, K. Bestuzheva, A. Chmiela, J. Dionísio, T. Donkiewicz, J. van Doornmalen, L. Eifler, M. Ghannam, A. Gleixner, C. Graczyk, K. Halbig, I. Hedtke, A. Hoen, C. Hojny, R. van der Hulst, D. Kamp, T. Koch, K. Kofler, J. Lentz, J. Manns, G. Mexi, E. Mühmer, M. E. Pfetsch, F. Schlösser, F. Serrano, Y. Shinano, M. Turner, S. Vigerske, D. Weninger, and L. Xu, "The SCIP Optimization Suite 9.0," Optimization Online, Technical Report, February 2024.
- [25] Gurobi Optimization, LLC, "Gurobi Optimizer Reference Manual," 2024. [Online]. Available: https://www.gurobi.com