GloSIS: The Global Soil Information System Web Ontology

Raul Palma^{a,*}, Bogusz Janiak^a, Luís Moreira de Sousa^b, Kathi Schleidt^c, Tomáš Řezník^d, Fenny van Egmond^b, Johan Leenaars^b, Dimitrios Moshou^e, Abdul Mouazen^f, Peter Wilson^g, David Medyckyj-Scott^h, Alistair Ritchie^h, Yusuf Yiginiⁱ and Ronald Vargasⁱ ^a Poznań Supercomputing and Networking Center - PSNC, Poznań, Poland E-mails: rpalma@man.poznan.pl, bjaniak@man.poznan.pl ^b ISRIC - World Soil Information, Wageningen, The Netherlands E-mails: luis.desousa@isric.org, fenny.vanegmond@isric.org, johan.leenaars@isric.org ^c DataCove, Vienna, Austria E-mail: kathi@datacove.eu ^d Masaryk University, Faculty of Science, Department of Geography, Kotlářská 2, 611 37, Brno, Czech Republic *E-mail: tomas.reznik@sci.muni.cz* ^e Aristotle University of Thessaloniki, Thessaloniki, Greece E-mail: dmoshou@agro.auth.gr ^f Department of Environment, Ghent University, Gent, Belgium E-mail: Abdul.Mouazen@UGent.be ^g CSIRO - The Commonwealth Scientific and Industrial Research Organisation, Canberra, Australia E-mail: peter.wilson@csiro.au ^h Manaaki Whenua - Landcare Research, Lincoln, New Zealand E-mails: medyckyj-scottd@landcareresearch.co.nz, ritchiea@landcareresearch.co.nz ⁱ FAO - Food and Agriculture Organisation of the United Nations, Rome, Italy *E-mails:* yusuf.yigini@fao.org, ronald.yargas@fao.org

Abstract.

Established in 2012 by members of the Food and Agriculture Organisation (FAO), the Global Soil Partnership (GSP) is a global network of stakeholders promoting sound land and soil management practices towards a sustainable world food system. However, soil survey largely remains a local or regional activity, bound to heterogeneous methods and conventions. Recognising the relevance of global and trans-national policies towards sustainable land management practices, the GSP elected data harmonisation and exchange as one of its key lines of action. Building upon international standards and previous work towards a global soil data ontology, an improved domain model was eventually developed within the GSP [54], the basis for a Global Soil Information System (GloSIS). This work also identified the Semantic Web as a possible avenue to operationalise the domain model.

This article presents the GloSIS web ontology, an implementation of the GloSIS domain model with the Web Ontology Language (OWL). Thoroughly employing a host of Semantic Web standards (SOSA, SKOS, GeoSPARQL, QUDT), GloSIS lays out not only a soil data ontology but also an extensive set of ready-to-use code-lists for soil description and physio-chemical analysis. Various examples are provided on the provision and use of GloSIS-compliant linked data, showcasing the contribution of this ontology to the discovery, exploration, integration and access of soil data.

Keywords: Soil, Sustainability, Semantic model, SOSA/SSN, SKOS, GloSIS

1. Introduction and motivation

1.1. The importance of soils and related risks

Human population more than tripled since the end of World War II [33]. This growth has been accompanied by the densification of urban areas, with the share of population living in cities doubling, having surpassed 50% in 2010 [13]. Supporting this population has required unprecedented growth in food production. Nevertheless, dramatic increases in food output per unit area have meant an expansion of global agricultural area by just 30% in the past seven decades [40]. Albeit a success, this transformation and expansion of food production systems has placed unprecedented stress on soils. These are non-renewable natural resources, that if mismanaged can rapidly degrade down to a nonproductive state. Soils around the globe are presently impacted by the over-use of fertilisers, chemical contamination, loss of organic matter, salanisation, acidification and outright erosion [28]. These trends pose serious risks not only to food supply, but also to ecosystems, as they provide a myriad of services at the local, landscape and global levels [1, 15, 50].

Addressing these risks often requires an holistic approach, with policies and practices envisioned at a global scale. For instance, the reduction of soil erosion through land rehabilitation and development [6, 53], the protection of food production [14, 46, 47], or the preservation of biodiversity [2, 19, 51] and human livelihood [7]. However, the data necessary to develop such policies is collected, analysed and represented at many different scales, as these remain primarily region or country specific activities. The data harmonisation necessary towards the sustainable use of soils at the global scale remains a challenge [38].

1.2. GSP and its goals

The Global Soil Partnership (GSP) was established in 2012 by members of the Food and Agriculture Organisation of the United Nations (FAO) as a network of stakeholders in the soil domain. Its broad goals are to raise awareness to the importance of soils in attaining a sustainable agriculture and to promote good practices in land and soil management. The GSP involved the majority of the world's national soil information institutions, gathered around the International Network of Soil Information Institutions (INSII). The GSP defined five pillars of action structuring its activities:

- Pillar 1 Soil management promote the sustainable management of soil resources for soil protection, conservation and productivity.
- Pillar 2 Awareness raising encourage investment, technical cooperation, policy, education and awareness.
- Pillar 3 Research promote targeted soil research and development, considering synergies with related productive, environmental and social development.
- Pillar 4 Information and data enhance the quantity and quality of soil data and information: data collection (generation), analysis, validation, reporting, monitoring and integration with other disciplines.
- Pillar 5 Harmonisation targeting methods, measurements and indicators for the sustainable management and protection of soil resources.

The Action Plan for Pillar 5 [38] acknowledges various difficulties with the harmonisation of soil data. In most cases these data are collected and curated by national or regional institutions, focused on their local context, largely abstract from international or global concerns. This lack of homogeneity severely limits the availability and use of soil data. The transfer of data, methods and practices, between regions, or from global to local initiatives, is thus prone to hurdles and errors, putting at risk sustainable soil management goals.

Among the key priorities towards harmonisation identified in the Action Plan for Pillar 5 is the development of a soil information exchange infrastructure. This is broadly defined as "[...] a conceptual soil feature information model provid[ing] the framework for harmonisation such that the efficient exchange and collation of globally consistent data and information can occur". Data exchange is put forth both as an essential component of soil data harmonisation and also as a vector to that end, facilitating data integration, analysis and interpretation.

In the Action Plan for Pillar 4 [39] the GSP lays out the guidelines for the development of an authoritative global soil information. This system is envisioned as fulfilling three main functions:

- answer critical questions at the global scale;
- provide the global context for more local decisions;

^{*}Corresponding author. E-mail: rpalma@man.poznan.pl.

 supply fundamental soil data to understand Earthsystem processes to enable management of the major natural resource issues facing the world.

Draft implementation guidelines are laid out in Action Plan for Pillar 4, pointing to a federated system in which soil institutions provide access to their data through web services, all compliant to a common data exchange specification. The latter is leveraged on the outcome of Pillar 5, concerning the exchange of soil profile observations and descriptions, laboratory and field analytical data, plus derived products such as digital soil maps. Soil data exchange is thus set at the core of GSP, an unavoidable stepping stone to achieve its goals. As set out in the Action Plan for Pillar 5: "Pillar 5 is a basic foundation of Pillar 4, and an enabling mechanism for all GSP pillars providing and using global soil information."

1.3. International Consultancy towards a global soil information exchange

In 2019 the GSP launched a call for an international consultancy to assess the state-of-the-art in soil information exchanges and propose a path towards its operationalisation in line with the goals of Pillar 5. The results of this consultancy are gathered in [54]. In this work a detailed set of requirements was inventoried, sourced from meetings and interviews with various GSP stakeholders. Among them is the will to re-use existing models and exchange mechanisms as much as possible and assess the suitability of each regarding implementation (with Pillar 4 in view).

The consultancy identified relevant similarities between previous models targeting soil data exchange: ANZSoilML [44], INSPIRE Soil Theme [45], the ISO 28258 [22] standard and the model developed during the OGC Soil Interchange Experiment (OGC Soil IE) [35]. All of these models re-use the Observations and Measurements (O&M) domain model [11], an umbrella specification for the observations of natural phenomena, adopted in by ISO as a standard [21]. The relational data models of the World Soil Information Service (WoSIS) [4] and the Soil and Terrain programme (SOTER) [36] were also considered by the consultancy, even though they do not share the same O&M abstraction. However, since these data bases collect sizeable soil data in an harmonised manner, they provided insight on aspects such as the code-lists necessary to operationalise a soil data exchange.

The ISO 28258 model was selected as the most suitable starting point to operationalise the sought for exchange mechanism. The model was augmented with container classes encapsulating the Guidelines for Soil Description issued by the FAO [23], an abstraction of the code-lists necessary for the exchange. The resulting model is documented as a UML class diagram. Regarding implementation, the consultancy concluded on the suitability of both XML and RDF. XML was early on put forth as an implementation vehicle for O&M [10], whereas the more recent of publication of the Sensor, Observation, Sample, and Actuator ontology (SOSA) [24], an RDF-based counterpart to O&M, presents a clear path to an implementation on the Semantic Web.

1.4. Document Structure

This article starts by briefly reviewing previous models that tackled soil information exchange (Section 2). Section 3 presents the methodology, followed by the specification of the GloSIS web ontology, up to the maintenance aspects. Section 4 presents some example applications of the ontology, including methods for the discovery and access of soil data based on GloSIS. The article closes with considerations on future work in Section 5. All RDF assets composing the GloSIS web ontology, as well as its documentation are available at a public software respository ¹. Table 1 summarises the prefixes and corresponding namespaces used in the ontology and throughout this article.

2. Background and related work

The GloSIS domain model and web ontology follow on the steps of various earlier attempts at a framework for the exchange of soil data and knowledge. This section reviews the most relevant.

2.1. SOTER

The Global and National Soils and Terrain Digital Databases (SOTER) was an initiative of the International Society of Soil Science (ISSS), in cooperation with the United Nations Environment Programme, the International Soil Reference and Information Centre (ISRIC) and the FAO [34]. It was the first attempt to create a digital soil resource of global reach, making use of what were then emerging technolo-

¹https://github.com/glosis-ld/glosis

Table 1
Namespaces

	Namespaces
rdf	http://www.w3.org/1999/02/22-rdf-syntax-ns#
glosis_sp	http://w3id.org/glosis/model/siteplot/
glosis_pr	http://w3id.org/glosis/model/profile/
glosis_lh	http://w3id.org/glosis/model/layerhorizon/
glosis_cl	http://w3id.org/glosis/model/codelists/
glosis_proc	http://w3id.org/glosis/model/procedure/
ssn	http://www.w3.org/ns/ssn/
sosa	http://www.w3.org/ns/sosa/
qudt	http://qudt.org/schema/qudt/
unit	http://qudt.org/vocab/unit/
xsd	http://www.w3.org/2001/XMLSchema#
rdfs	http://www.w3.org/2000/01/rdf-schema#
gn	http://www.geonames.org/ontology#
nuts	http://nuts.geovocab.org/id/
gsp	http://www.opengis.net/ont/geosparql#
geof	http://www.opengis.net/def/function/geosparql/
iso28258	http://w3id.org/glosis/model/iso28258/2013#
iso19115-	http://def.isotc211.org/iso19115/-1/2018/Citation
1	AndResponsiblePartyInformation#
cap-parcel	http://lpis.ec.europa.eu/registry/applicationschema /cap-iacs-parcel#
lcc-cr	https://www.omg.org/spec/LCC/Countries/Country
	Representation/
skos	http://www.w3.org/2004/02/skos/core#
foaf	http://xmlns.com/foaf/0.1/

gies, such as Relational Data-Base Management Systems (RDBMS) and Geographic Information Systems (GIS). Whereas primarily targeting the production of digital maps for decision support, the SOTER initiative possibly embodied the first global digital vocabulary of soil properties and characteristics, assessed *in situ*, as well as via laboratory measurements. Albeit lacking an abstract formalisation (SOTER pre-dates both UML and OWL), the ancient SOTER data-bases remained a reference to the development of subsequent soil information models.

2.2. ISO 28258

The international standard "Soil quality — Digital exchange of soil-related data" (ISO number 28253) resulted from a joint effort by the ISO technical committee "Soil quality" and the technical committee "Soil characterisation" of the European Committee for Standardisation (CEN). Recognising a need to combine soil with other kinds of data This standard set out to produce a general framework for the exchange of soil data, recognising the need to combine soil with other kinds of data.

ISO 28258 is documented with a UML domain model, applying the O&M framework to the soil domain. It abstracts familiar concepts in soil science such as Site, Plot, Profile, Horizon, Layer or SoilSpecimen. An XML exchange schema is derived from this domain model, further adopting the Geography Markup Language (GML) for the encoding of geo-spatial information. The standard was conceived as an empty container, lacking any kind of controlled content. It is meant to be further specialised for the actual use (possibly at regional or national scale).

2.3. ANZSoilML

The Australian and New Zealand Soil Mark-up Language (ANZSoilML) [44] results from a joint effort by CSIRO in Australia and New Zealand's Manaaki Whenua to support the exchange of soil and landscape data. Its domain model was possibly the first application of O&M to this domain, targeting the soil properties and related landscape features specified by the institutional soil survey handbooks used in Australia and New Zeeland [32, 37]. This model outlines a hierarchy of observably features, including the concepts SoilSurface, SoilHorizon, Soil and SoilProfile. The description of soil composition imports concepts from GeoSciML [43].

ANZSoilML is formalised as a UML domain model from which a XML schema is obtained, relying on the *ComplexFeature* abstraction that underlies the SOAP/XML web services specified by the OGC. A set of controlled vocabularies were developed for ANZ-SoilML, providing values for categorical soil properties and laboratory analysis methods. However, these were never made mandatory, the model open to use with alternative vocabularies. More recently these vocabularies were transformed into RDF resources, in order to be managed with modern Semantic Web technologies.

2.4. The Soil Theme in INSPIRE

The INSPIRE directive of the European Union came into force in 2007 aiming to create a spatial environmental data infrastructure for the Union. A detailed data specification for the soil theme was published by the European Commission in 2013 [45], supported by a detailed domain model documented as a UML class diagram. The model provides more depth for soil inventory data, relying heavily on O&M in the specification of soil properties observations (both numerical and descriptive). The features of interest identified in this model match familiar concepts in soil surveying: SoilBody, SoilSite, SoilPlot, SoilProfile, SoilLayer, SoilHorizon (vide Figure 2.4).

While the domain model is documented as UML, there is no enforcing policy from the European Commission regarding implementation. Guidelines have been published by the INSPIRE Maintenance and Implementation Group (MIG) on possible implementation technologies, such as GeoPackage ². An infrastructure has been set in place to register the code-lists of all INSPIRE themes, currently maintained by the Joint Research Centre ³. In the Soil Theme there are mostly composed by broad concepts that must be further redefined by member states. The European Commission has set up a dedicated platform named IN-SPIRE Geoportal ⁴ functioning as a single access point to the INSPIRE-compliant data services provided by the EU member states.

2.5. OGC Soil IE

The Working Group on Soil Information Standards (WGSIS) of the International Union of Soil Sciences (IUSS) acknowledged the parallel efforts in Oceania (ANZSoilML), Europe (INSPIRE) and by ISO towards a soil information exchange mechanism. However, in the perspective of the WGSIS these concurrent initiatives were leading to a dispersed landscape in need of consolidation. Under the auspices of the OGC, the WGSIS set out the Soil Interoperability Experiment (SoilIE), aiming to reconcile the existing soil information domain models into a single exchange paradigm. As with previous efforts, SoilIE relied heavily on O&M to express the aspect of soil sampling and analysis, but going into considerable more detail. In a complex structure of sub-models, the SoilIE domain model specifies a large number of features, some similar to other models (e.g. Site, Plot, SoilProfile, Layer, Horizon) plus more particular ones, like SoilFeature, Soil, Component or Station.

Contrary to the "empty shell" approach of ISO 28258, SoillE went on to define in detail the soil

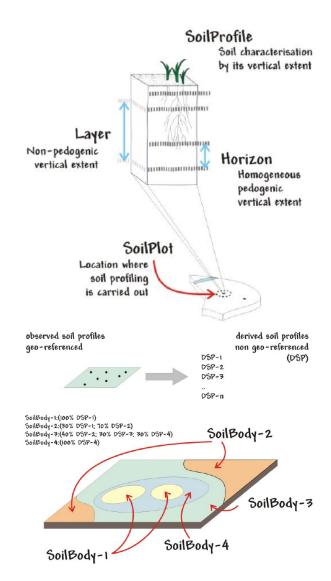


Fig. 1. Visual representation of the main feature of interest in the INSPIRE domain model [45]. Image re-used according to Decision 2011/833/EU of the European Commission.

properties subject to exchange. To this end the experiment relied primarily on the FAO Guidelines for Soil Description [23], with additional guidance from the USDA Field Book for Describing and Sampling Soils [42]. The experimental implementation took an hybrid approach. The domain model was encoded as a XML schema (known as SoilIEML) following the principles laid out in ISO 19136 [20], reliant on GML for geo-spatial features. This XML schema was the base for a series of OGC-compliant web services (Web Feature Service (WFS) in particular). The Simple Knowledge Organisation System (SKOS) was

²https://github.com/INSPIRE-MIF/gp-geopackage-encodings

³https://inspire.ec.europa.eu/registry

⁴https://inspire-geoportal.ec.europa.eu/

selected as preferred vehicle for controlled content (e.g. code-lists). The integration of the Semantic Web based SKOS with the XML schema proved problematic, with XLINK attributes eventually used to refer SKOS based URIs. Bespoke URI resolution services services were set up to de-reference SKOS concepts. This approached showcased the employment of a soil information schema used as actual exchange mechanism and not as a prescription for data structuring by providers.

3. Ontology Specification and Implementation

3.1. Methodology

The GloSIS web ontology was built following the NeOn methodology [18] as a reference, and following an iterative-incremental model for the continuous improvement and extension of the ontology through multiple iterations. NeOn identifies various scenarios for building ontologies and ontology networks. In particular, the following scenario were used:

- From specification to implementation, which includes the core activities that have to be performed in any ontology development.
- Reusing and re-engineering non-ontological resources (NORs), which identifies relevant NORs, transform them into ontologies and reuses them to build the target ontology. This is further described in section 3.3.1.
- Reusing ontological resources, which reuses existing ontological resources for building ontology networks. This is further described in section 3.3.2.
- Reusing ontology design patterns, which reuses ODPs (Ontology Design Patterns) to reduce modeling difficulties, to speed up the modeling process, or to check the adequacy of modeling decisions. Two main patterns were reused: i) the Sensor, Observation, Sample, and Actuator (SOSA) that is a revised and expanded version of the Stimulus Sensor Observation (SSO) ODP ⁵; ii) the OWL and SKOS pattern to model different parts of the same conceptualisation side by side (Formal / Semi-Formal Hybrid - Part OWL, Part SKOS), as described in https://www.w3.org/200 6/07/SWD/SKOS/skos-and-owl/master.html. In

particular, this pattern was used for the codelist definitions, which is also in alignment with the ISO/IS 19150-2 (Rules for developing ontologies in the Web Ontology Language), and with the common practice of different standards, e.g., https://www.w3.org/TR/vocab-data-cube/#sch emes-intro.

For more detailed information please refer to the GloSIS repository wiki ⁶.

3.2. Requirements

The GloSIS domain model shall as far as possible support the general requirements listed below; these requirements have been gleaned from the various inputs received as well as the discussions to date. The requirements presented below have been defined in line with the principles of software engineering.

- Re-use existing standardisation efforts to avoid developing a completely new model.
 - * Re-use ANZSoilML as a basis/integrate relevant soil concepts.
 - * Re-use ISO 28258 as a basis.
 - * Integrate relevant soil concepts from the OGC Soil Interoperability Experiment.
 - * Integrate relevant soil concepts from the SOTER/IS-RIC model.
 - * Resulting model should be simple and easy to use.
- Support the properties pertaining to soil body as defined in the UN FAO Guidelines for soil description in a general way.
 - * Design a generalised mechanism providing data users insight as to what properties are available pertaining to a specific soil body.
 - * Codelists/vocabularies (ontologies) shall be developed for linking the domain model with explicit soil body properties.
 - * Include codelists/vocabularies (ontologies), but in a way that they can be added/modified/deleted without changing the domain model itself.
 - * AGROVOC terms should be used as a basis to avoid terms duplication.

⁵see: https://www.w3.org/TR/vocab-ssn/#Developments

⁶https://github.com/glosis-ld/glosis/wiki/Methodology

- * The model shall specify the main "groups" of soil body properties according to the UN FAO Guidelines for soil description.
- The model shall support the properties inventoried by the GSP in the report "Specifications for the Tier 1 and Tier 2 soil profile databases of the Global Soil Information System (GloSIS)" [3].
- Decision on which concepts (Observed Properties) are considered as attributes (if any) and which should be provided as observations (as access to measurement metadata may be required) needs to be reached.
- Concept for indicating observed properties available on the soil features should be supported.
- Platform agnostic soil domain model, i.e. abstract specification (in the terms of the Open Geospatial Consortium), should be elaborated to provide a common basis for all ongoing and future developments.
- Provide mappings between the newly developed model and all the existing data exchange models.

Finally, the model should provide the basis to allow the publication and harmonization of soil-related data following the Linked Data principles, enabling the provision of an integrated view over various (previously disconnected) datasets. This, in addition to the requirements to create and link codelists/vocabularies, the provision of mappings, and the reuse of existing standards, require the model to be available in the form of an ontology.

3.3. Conceptualisation and Implementation

The GloSIS domain model, initially realised as a UML model, was used as the basis to derive the target ontology. The model is composed of two main class types, the container classes, which are abstract classes used only for grouping observations (measurements) in a more readable manner, and spatial object types, which are the main GloSIS classes. The spatial object types are connected to the related observations via the connection with the container classes. Each of these two main types of classes was transformed and postprocessed to generate the final ontology.

Based on the requirements described in Section 3.2, ISO 28258:2013 Soil quality – Digital exchange of soil-related data incl. Amd 1 (ISO 28258) was used to represent the top-level structure of the GloSIS web ontology. In order to better understand the steps taken for this task, one must first understand the basic struc-

ture of ISO 28258. At the most abstract level, the two core components of ISO 28258 pertain on the one hand to a set of spatial object types describing soil objects as well as artefacts generated by soil sampling, on the other hand various observations or measurements of physiochemical properties on these objects. When extending this model for a specific usage area, one must determine if the information being extended is of a more static type, and thus should be appended to the spatial object type, or of a more dynamic nature, or also a value that can be determined via vastly different methodologies, and thus should be provided as an observation on the spatial object type.

The initial challenge in creating the GloSIS web ontology was identifying which spatial object types are required for the provision of the necessary information. Based on the GloSIS data requirements the following spatial data types were identified: i) Site, ii) Plot, iii) Surface, iv) Sample, v) Specimen, vi) Profile, vii) Horizon, viii) Layer, ix) Grid

In a second step, the information requirements to each of these spatial object types was agreed upon with the experts, whereby basis was provided by the FAO Guidelines for Soil Description [23] and the GSP report "Specifications for the Tier 1 and Tier 2 soil profile databases of the Global Soil Information System" [3]. For this purpose, a spreadsheet was created with a row for every possible soil property, a column for each of the spatial object types. This matrix guided all further modelling work. Based on the understanding of the information requirements to each of these spatial object types, a decision had to be reached on how this information will be linked to the spatial object types. Based on the constraints laid down by ISO 28258, there were two main options available:

- 1. provide this information as an attribute of a specialised spatial object type;
- 2. provide this information as an O&M Observation referencing a specialised spatial object type.

While the first option is simpler to implement, the second allows for far more flexibility and precision pertaining to the information content. This is of particular relevance in the GloSIS context, as the model must support a very heterogeneous data provider community; one cannot mandate how data is to be ascertained, instead being grateful that data is available at all. Thus, we believe that through the wide use of the O&M Observation model, we can allow for well-structured provision of both data as we wish it to be, following the agreed methods and procedures, as well as other avail-

able data, whereby derivations from the agreed methods and procedures can be properly documented.

Once the GloSIS model was finalised and implemented as a UML model (as mentioned above), the final ontology was generated in two major steps: first the UML model was transformed into an OWL ontology, and then the output was aligned with SOSA/SSN and O&M. Based on the acquired knowledge and previous experience (e.g., FOODIE project), a semi-automatic transformation process was carried out with the help of the tool called ShapeChange ⁷. ShapeChange enables the generation of an ontology following the ISO/IS 19150-2 standard, which defines rules for mapping ISO geographic information from UML models to OWL ontologies.

The output ontology generated by ShapeChange provided a good starting point to produce the final GloSIS web ontology, but it required substantial postprocessing tasks, as described in the following sections.

3.3.1. Reusing and Reengineering Non-Ontological Resources

The GloSIS UML model ⁸ was released as an Enterprise Architect project ⁹. The project had to be modified before a successful transformation using ShapeChange could be carried out. In particular, it was necessary to add an ApplicationSchema in the Stereotype of each package and assign the targetNamespace property to the GloSIS namespace: http://w3id.org/glosis/model. This change was applied to all GloSIS packages, namely: CodeLists, General, Layer-Horizon, Observation, Profile, Site-Plot, and Surface, and thereafter they were saved as XMI 1.0 (XML Metadata Interchange)¹⁰. The model complexity required publishing each package to a separated XMI 1.0 file.

The next step required providing missing DataTypes information manually, such as:

- OM_CategoryObservation,
- OM_Measurement,
- OM_TruthObservation,
- OM_ComplexObservation,
- CharacterString.

The primary mechanism for providing arguments to ShapeChange is the configuration file. GloSIS implementation re-used the default configuration provided with ShapeChange for testing purposes.¹¹. The vanilla configuration file had to be adjusted for GloSIS transformation needs. Some of the most notable modifications included:

- Removing inputs="TRF" from <TargetOwl> node, as no transformer was used.
- Adjusting URIbase value.
- Adding source targetParameter.
- Adding namespaces of additional vocabularies used in the customized transformation rules, such as¹²: ssn, sosa, lcc-cr, iso19115-1, qudt, foaf.
- Introducing few additional mapping rules:
 - 1. OM_CategoryObservation \rightarrow
 - sosa:ObservableProperty
 - 2. OM_Measurement \rightarrow sosa:Observation
 - 3. CountryCodeValue \rightarrow lcc-cr:Alpha2Code
 - 4. DQ_PositionalAccuracy \rightarrow ssn:Property
 - 5. CI_ResponsibleParty \rightarrow foaf:Agent
 - 6. TM_Instant \rightarrow xsd:dateTime
- Introducing some new encoding rules.

Once the configuration was completed, the transformation was carried out by invoking the ShapeChange processor in the command line with the customised config file as an input.

The crude result of the transformation contained all container classes from the UML model (see fig.3.3.1) represented as subclasses of gsp:Feature and their relationship to spatial data types. Alongside the properties in the container classes, also known as container types. All container types were modeled as Object Properties with inchoate and shallow connections to the SOSA/SSN taxonomy.

Listing	1:	Container	Type
---------	----	-----------	------

<pre>glosis:Concentrations.mineralConcSize</pre>		
<pre>a owl:ObjectProperty ; rdfs:domain</pre>		
<pre>glosis:Concentrations ; rdfs:range</pre>		
<pre>sosa:ObservableProperty ;</pre>		
skos:definition "Result should be of		
type		
MineralConcSizeValue\nObservedProperty		
= MineralConcSize"@en .		

¹¹https://shapechange.net/resources/test/testXMI.xml
¹²Table:1

⁷https://shapechange.net/

⁸The model can be downloaded from https://files.isric.org/project s/glosis/uml/, username: "glosis", password: "soil4live".

⁹https://sparxsystems.com/products/ea/index.html

¹⁰https://shapechange.net/app-schemas/xmi/

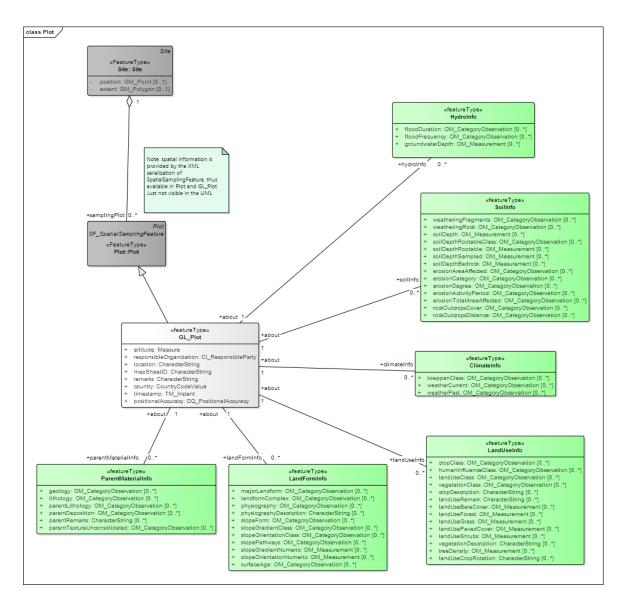


Fig. 2. Plot spatial object type overview, where green boxes refer to container classes, dark grey to ISO28258 spatial object types and light grey to GloSIS spatial object types

After the transformation, the spatial object types were represented as subclasses of gsp:Feature and connections between those classes, and container classes were represented as object properties with range and domain.

Listing 2: Spatial Object Class

glosis:GL_Plot a owl:Class ;
rdfs:subClassOf gsp:Feature .

Listing 3: Connection

```
glosis:GL_Plot.climateInfo a
owl:ObjectProperty ; rdfs:domain
glosis:GL_Plot ; rdfs:range
glosis:ClimateInfo .
```

3.3.2. Reusing Ontological Resources

SOSA/SSN is a lightweight but self-contained core ontology. It has already been used in GloSIS as the base model to represent observations. Nonetheless, various DataType elements present in the UML representation required a more complex approach. The post-processing part required cleaning the ontology at first. Namely, removing container classes alongside the pointers between them and spatial object types. Secondly, the development of object properties while aligning them to SOSA/SSN considering their data type. The latter was a complex task that is presented with regard to DataType elements. CharacterString was the simplest of these. All container types that were associated with it were modeled as owl:DataTypeProperty, with a range of simple string and literal definition.

Listing 4: Container Type - CharacterString

```
glosis_sp:physiographyDescription a
owl:DatatypeProperty ; rdfs:range
xsd:string ; skos:definition
"Description of the local
physiography"@en .
```

There was considerably more variability with postprocessing various observation types and measurements. All of them were represented as subclasses of sosa:Observation.

Listing 5: Modeling Observations

```
glosis_cm:FragmentCover a owl:Class ;
  rdfs:label "FragmentCover"@en;
  skos:definition "Guidelines for Soil
    Description issued by the FAO: table
    15,1"@en ;
  rdfs:subClassOf sosa:Observation ;
  rdfs:subClassOf [ a owl:Restriction ;
    owl:onProperty sosa:hasResult ;
    owl:someValuesFrom
    glosis_cl:FragmentCoverValueCode ] ;
  rdfs:subClassOf [ a owl:Restriction ;
    owl:onProperty sosa:observedProperty
    ; owl:hasValue
    glosis_cm:fragmentCoverProperty ] .
```

Moreover, they were restricted by constraining the various owl properties. A feature of interest restriction was applied uniformly across all observations, connecting them to the spatial object type(s).

Listing 6: Feature of Interest restriction

```
rdfs:subClassOf [ a owl:Restriction ;
owl:onProperty
sosa:hasFeatureOfInterest ;
owl:allValuesFrom [owl:unionOf
(glosis_lh:GL_Layer
glosis_lh:GL_Horizon) ] ];
```

The result restriction is represented differently depending on the type. The string is represented with sosa:hasSimpleResult.

Listing 7: Simple result restriction

```
rdfs:subClassOf [ a owl:Restriction ;
owl:onProperty sosa:hasSimpleResult ;
owl:allValuesFrom xsd:string ] ;
```

In the case of the result being an auxiliary class containing a code-list, the model would incorporate sosa:hasResult instead. The code-list class is referenced with the owl:someValuesFrom object property, leaving observation instances open to use with other code-lists. This is one of the flexibility mechanisms allowing data providers to exchange controlled content that may not feature directly in the ontology.

Listing 8: Result restriction

<pre>rdfs:subClassOf [a owl:Restriction ;</pre>	
<pre>owl:onProperty sosa:hasResult ;</pre>	
owl:someValuesFrom	
<pre>glosis_cl:RootsAbundanceValueCode] ;</pre>	

Numerical results requiring restrictions such as units of measure (mostly those pretaining to physiochemical observations) were leveraged on the QUDT ontology. Sub-classes of qudt:QuantityValue provide the hook for these restrictions.

Listing 9: Numerical result class

<pre>glosis_lh:BulkDensityWholeSoilValue a</pre>
<pre>owl:Class;</pre>
<pre>rdfs:label "BulkDensityWholeSoilValue"@en</pre>
;
<pre>skos:definition "ISRIC Report 2019/01:</pre>
Tier 1 and Tier 2 data in the context
of the federated Global Soil
Information System. Appendix 3"@en ;
rdfs:subClassOf gudt:QuantityValue ;
<pre>rdfs:subClassOf [a owl:Restriction ;</pre>
<pre>owl:onProperty gudt:numericValue ;</pre>
owl:allValuesFrom xsd:float];
<pre>rdfs:subClassOf [a owl:Restriction ;</pre>
owl:onProperty gudt:unit;
owl:hasValue unit:KiloGM-PER-DeciM3] .
owi.nasvaide unic.niioon ibn beeinsj .

Each code-list is modeled using a class and a concept scheme. The concept scheme is defined as an individual of type skos:ConceptScheme, while the class is defined as a subclass of skos:Concept. Both elements are pointing to each other via rdfs:seeAlso In order to facilitate the reuse, extension, and mainobject property. Then, each code-list value is modeled as an individual of the defined class and skos: Concept, and in the scheme of the associated ConceptScheme individual. Furthermore, the class includes an enumeration of all the code-list value individuals as a Collection¹³.

Listing 10: Code List

```
glosis_cl:rootsAbundanceValueCode a
    skos:ConceptScheme ;
   skos:prefLabel "Code list for
       RootsAbundanceValue - codelist
       scheme"@en; rdfs:label "Code list for
       RootsAbundanceValue - codelist
       scheme"@en; skos:note "This code list
       provides the RootsAbundanceValue."@en;
   skos:definition "Guidelines for Soil
       Description issued by the FAO: table
       80" :
   rdfs:seeAlso
   glosis_cl:RootsAbundanceValueCode .
 ## The code list Class
glosis_cl:RootsAbundanceValueCode a
    owl:Class; rdfs:subClassOf skos:Concept ;
   rdfs:label "Code list for
       RootsAbundanceValue - codelist
       class"@en; rdfs:comment "This code
       list provides the
       RootsAbundanceValue."@en;
   skos:definition "Guidelines for Soil
       Description issued by the FAO: table
       80";
   rdfs:seeAlso
       glosis_cl:rootsAbundanceValueCode ;
   owl:oneOf (
      glosis_cl:rootsAbundanceValueCode-N
      glosis_cl:rootsAbundanceValueCode-V
      glosis_cl:rootsAbundanceValueCode-F
      glosis_cl:rootsAbundanceValueCode-C
      glosis_cl:rootsAbundanceValueCode-M )
 ## One individual value
glosis cl:rootsAbundanceValueCode-N a
    skos:Concept,
    glosis_cl:RootsAbundanceValueCode;
 skos:topConceptOf
     glosis_cl:rootsAbundanceValueCode;
```

skos:prefLabel "None"@en ; skos:notation "N" ; skos:definition "< 2 mm (number)0;> 2 mm (number)0"; skos:inScheme

glosis_cl:rootsAbundanceValueCode .

13https://www.w3.org/TR/rdf-schema/#ch_collectionvocab

tenance, code-lists were modeled in a separated module

If the result is a numerical value, the model uses sosa:hasResult restriction, similar to the codelist approach. The auxiliary class that we link to the observation represents a numeric value type (integer, float, boolean). The class itself is defined as a subclass of quadt: Quantity Value, and it is restricted by constraining the properties gudt:numericValue and qudt: unit to a particular numeric type (e.g., xsd:integer) and unit of measurement (e.g., percent), respectively.

Listing 11: Numeric Value

```
glosis_sp:LandUseGrassValue a owl:Class ;
 rdfs:label "LandUseGrassValue"@en ;
     skos:definition "ISRIC Report 2019/01:
     Tier 1 and Tier 2 data in the context
     of the federated Global Soil
     Information System. Appendix 1"@en ;
 rdfs:subClassOf gudt:QuantityValue ;
     rdfs:subClassOf
   [ a owl:Restriction ; owl:onProperty
   qudt:numericValue ; owl:allValuesFrom
   xsd:integer ] ; rdfs:subClassOf [ a
   owl:Restriction ; owl:onProperty
   qudt:unit ; owl:hasValue
   unit:PERCENT] .
```

Finally, the last restriction is linking the observation with the observed soil property, defined as an instance of sosa:ObservableProperty.

Listing 12: Observed Property

```
glosis_sp:parentLithologyProperty a
    sosa:ObservableProperty ;
   rdfs:label "parentLithologyProperty"@en;
   skos:definition "Guidelines for Soil
       Description issued by the FAO: table
       12"@en .
```

There are few cases where sosa:observedProperty links the observation with a code-list.

Listing 13: Code List for ObservableProperty

```
glosis_cl:SandPropertyCode a owl:Class ;
   rdfs:label "Code list for SandProperty
       codelist class"@en ;
   rdfs:comment "This code list provides the
       SandProperty."@en ;
   skos:definition "ISRIC Report 2019/01:
       Tier 1 and Tier 2 data in the context
```

```
of the federated Global Soil
    Information System. Appendix 3" ;
rdfs:seeAlso glosis_cl:sandPropertyCode ;
rdfs:subClassOf skos:Concept,
    sosa:ObservableProperty ;
```

In those cases the code-list for the observed soil property is created based on the same approach to the one presented for the result. The only difference is that the class representing the corresponding code-list is also defined as a sub-class of sosa:ObservableProperty:Restriction; owl:cardinality "1"^^xsd:nonNegativeInteger; owl:onProperty glosis_sp:mapSheetID]; rdfs:subClassOf[a

ShapeChange's transformation resulted in spatial object types being represented only as subclasses of geosparql Feature¹⁴ (See Listing 2). One of the post-processing goals was to enrich these classes and remove redundant connections between spatial object types and container classes (See Listing 3). To achieve it the spatial object types were then aligned with the ISO 28258 standard. As there is no web ontology available for such a standard, an additional module for modeling the relevant parts of this standard, was created manually. All properties directly associated with the spatial object types were captured as data type or object type properties and restricted with range and cardinality.

Listing 14: Spatial Object Type aligned with iso28258

```
glosis_sp:GL_Plot a owl:Class ;
rdfs:subClassOf iso28258:Plot ;
rdfs:subClassOf [ a
owl:Restriction ;
owl:cardinality
"1"^^xsd:nonNegativeInteger ;
owl:onProperty glosis_sp:location
] ; rdfs:subClassOf [ a
owl:Restriction ; owl:cardinality
"1"^^xsd:nonNegativeInteger ;
owl:onProperty glosis_sp:remarks
] ; rdfs:subClassOf [ a
owl:Restriction ; owl:cardinality
"1"^^xsd:nonNegativeInteger ;
owl:onProperty
glosis_sp:responsibleOrganization
] ; rdfs:subClassOf [ a
owl:Restriction ;
owl:cardinality
"1"^^xsd:nonNegativeInteger ;
owl:onProperty
glosis_sp:positionalAccuracy ] ;
rdfs:subClassOf [ a
owl:Restriction ; owl:cardinality
"1"^^xsd:nonNegativeInteger ;
owl:onProperty glosis_sp:altitude
```

```
14http://www.opengis.net/ont/geosparql
```

```
]; rdfs:subClassOf [ a
owl:Restriction ; owl:cardinality
"1"^^xsd:nonNegativeInteger ;
owl:onProperty
glosis_sp:timestamp ] ;
rdfs:subClassOf [ a
owl:Restriction ; owl:cardinality
"1"^^xsd:nonNegativeInteger ;
owl:onProperty
glosis_sp:mapSheetID ] ;
rdfs:subClassOf [ a
erty]:Restriction ; owl:cardinality
"1"^^xsd:nonNegativeInteger ;
owl:onProperty glosis_sp:country
] .
```

3.3.3. Introduction of Procedure code-lists

A long standing issue in the semantics of soil science is the conflation of soil property and laboratory analysis concepts. *Ad hoc* soil datasets often commingle in a single item the soil property, the laboratory process used to assess it, and on occasion even the units of measure. The OGC SoilIE [35] identified this as a major hindrance to the correct exchange of soil information. Some of the soil properties inventoried in the GloSIS domain model yielded this problem.

In order to address this and further exemplify the rich use of the resulting GloSIS web ontology, a thorough inventory of physio-chemical analysis processes was gathered. The primary source of this inventory was the output of the Africa Soil Profiles Database [29], with further insight gathered from the WoSIS database and procedures manual [5]. A further spreadsheet was developed with this information, adding also bibliographic references and existing on-line resources detailing each laboratory process.

A small transformation was created to produce a new module in he GloSIS web ontology from this spreadsheet, following on the framework applied with the ShapeChange transformation and making use of the SOSA/SSN and SKOS Web ontologies. Each laboratory process is expressed both as an instance of sosa:Procedure and of skos:Concept. The SKOS ontology is employed not only to formalise the description of the procedure, but also to build a hierarchical structure between less or more detailed laboratory methods (applying the skos:broader and skos:narrower predicates). Listing 15 provides and example with a classical laboratory process to assess total Nitrogen content in the soil. The SOSA/SSN ontology provided the means to relate procedures with soil properties, through the enrichment of sosa:Observation classes with sosa:usedProcedure object properties. As in the case of controlled code-lists, the ranges of these object properties are left open to alternative use with owl:someValuesFrom predicates. The diagram in Figure 3.3.3 presents these relationships in visual form.

Listing 15: Procedure instance for the Kjedahl process of Nitrogen content assessment.

```
glosis_proc:nitrogenTotalProcedure-TotalN_kjeldahl
    a skos:Concept.
    glosis_proc:NitrogenTotalProcedure;
   skos:topConceptOf
       glosis_proc:nitrogenTotalProcedure;
   skos:prefLabel "TotalN_kjeldahl"@en ;
   skos:notation "TotalN_kjeldahl" ;
   skos:definition "Method of Kjeldahl
       (digestion)";
   skos:scopeNote
       <https://en.wikipedia.org/wiki/Kjeldahl_methodsa:Sample is equivalent to</pre>
   skos:scopeNote "Kjeldahl, J. (1883) 'Neue
       Methode zur Bestimmung des
       Stickstoffs in organischen Korpern'
       (New method for the determination of
       nitrogen in organic substances),
                                                    ogy.
       Zeitschrift fur analytische Chemie,
       22 (1) : 366-383.";
   skos:inScheme
       glosis_proc:nitrogenTotalProcedure .
```

3.4. Ontology Overview

Considering readability and having in mind the best software development practices (e.g., "Do not Repeat Yourself"), the ontology was implemented following a modular approach as a networked ontology, facilitating its reusability, extensibility, and maintainability. For instance, all code-lists were implemented within the "code-list" module, and observations referenced across multiple modules were moved into a separate module called the "common module". Additionally, as mentioned above, one of the most crucial aspects of post-processing was to align all the spatial object types with the ISO 28258 standard. That task was far from being straightforward since there is no existing ontology for this standard that could be used as a reference. Therefore, the "iso28258" module was created to introduce ISO features that were indispensable for connecting the GloSIS web ontology with an ISO 28258 standard. For this task, it was necessary to rely on the documentation of the standard. Additionally, this module includes alignment between elements in different ISO standards and other ontologies relevant to GloSIS. Some of these alignments include the definition of the following classes to be equivalent:

- gsp:Feature and iso19156_GFI:GFI_Feature;
- sosa:Sample and iso19156_SF:SF_SamplingFeature;
- sosa:Observation and iso19156_OB:OM_Observation.

The GloSIS classes are connected to the "iso28258" module and other ISO classes through inheritance as depicted on the diagram below:

There are a few important notes that complement the depicted diagram. First, iso19156_GFI:GFI_Feature is an equivalent of gsp:Feature.

Secondly, sosa:FeatureOfInterest inherits from

iso19156_GFI:GFI_DomainFeature. Finally, the alignment between sosa/ssn ontology and ISO 19156:

```
iso19156_SF:SF_SamplingFeature,
```

and sosa:Observation corresponds to

iso19156_OB:OM_Observation. Those alignments are explicitly stated in the ISO module of ontol-

3.4.1. Ontology modules

The current version of the whole ontology consists of 12 modules. The modular approach allows for the introduction of new extensions and modules whenever it is needed. Contents of the ontology (release v1.0.1):

- glosis_main: master module that imports all the components making the ontology simpler to use;
- iso28258: contains all ISO 28258 elements necessary to represent GloSIS, along with the mappings between ISO ontologies, SOSA/SSN, and GeoSPARQL;
- glosis layer horizon: contains all classes and properties to describe the domain of soil with a certain vertical extension, which is a layer (developed through non-pedogenic processes, displaying an unconformity to possibly over- or underlying adjacent domains) or a horizon (more or less parallel to the surface and is homogeneous for most morphological and analytical characteristics, developed in a parent material through pedogenic processes or made up of in-situ sedimented organic residues of up-growing plants (peat));
- glosis_siteplot: contains the classes and properties to describe soil sites (a defined area which is subject to a soil quality investigation) and soil

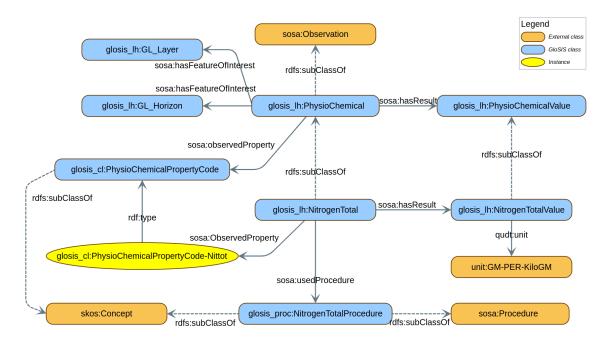


Fig. 3. Schematics of a GloSIS observation. Blue: GloSIS classes, orange: external classes, yellow: GloSIS instances.

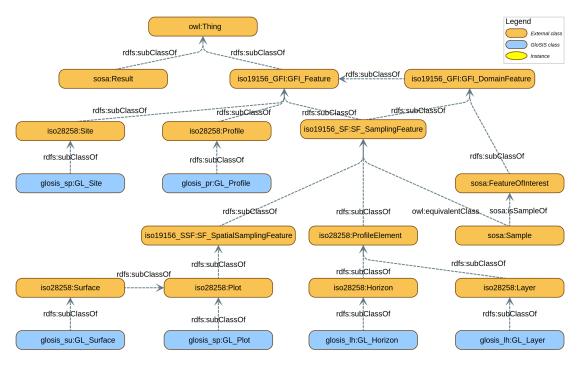


Fig. 4. GloSIS web ontology - connection between spatial object types and ISO 28258

plots (an elementary area where individual obser-

 glosis_profile: contains the classes and properties to describe a soil profile, which is a describable representation of the soil that is characterised by

vations are made and/or samples are taken);

a vertical succession of horizons or at least one or several parent materials layers. Soil profile is an ordered set of soil horizons and/or layers;

- glosis_surface: contains the classes and properties to describe soil surfaces (a subtype of a plot with surface shape. Surfaces may be located within other surfaces);
- glosis_observation: contains the spatial object type to describe the observation process, which is a subtype of OM_Process, and it is used to generate the result of the observation;
- glosis_procedure: contains the code-lists identifying laboratory processes employed to assess physio-chemical soil properties;
- glosis_common: contains all classes and properties that are used among multiple modules;
- glosis_cl: contains all the code-lists;
- glosis_unit: module that introduces additional units of measurement that are absent from the qutd ontology.

3.4.2. Use of Permanent Identifiers

In line with best practices, the GloSIS web ontology has been implemented and released using persistent and resolvable identifiers, allowing access to the ontology on the Web via its URI and ensuring the sustainability of the ontology over time. In particular, the w3id service for persistent identifiers has been used. The service supports content negotiation, for example, to return an HTML page or the ontology source, depending on the client.

The base URI of the GloSIS web ontology is https://w3id.org/glosis/model. When accessed from a web browser, this URI redirects to the GloSIS documentation entry page, otherwise it redirects to the GloSIS main module, which is the only one needed to load the full ontology in an application or ontology editor. Similarly, each individual module is accessible via permanent URIs in the form: https://w3id.org/

glosis/model/{module_name}, which redirect the client to the ontology module documentation page or to the ontology module source, depending on the client. Furthermore, the ontology terms are also resolvable and, except for the codelist terms, their URIs redirect to the term section in the corresponding module documentation page, or to the ontology module source, depending on the client. Regarding the Glo-SIS codelists (concept schemes), in collaboration with OGC, they have been uploaded and made available via the OGC Rainbow service (also referred as *defi*- nition server). Hence, the URIs of codelists and their concepts redirect to their definition in the OGC server (e.g., http://w3id.org/glosis/model/ codelists/physioChemicalPropertyCode).

3.4.3. Documentation

The various modules of the GloSIS web ontology are documented with a series of HTML pages generated automatically by the Wizard for Documenting Ontologies (WIDOCO) [16]. Written in Java, this software is able to inspect a Web ontology and generate human-friendly documentation for all its classes, data types and data properties, in a well organised structure. The output documents apply internal HTML links to facilitate navigation among the different sections. It also integrates with WebVOWL [31] for automatic diagram generation.

WIDOCO is also able to extract some meta-data from the ontology, in order to document its authorship, provenance and licensing. However, it is not able to fully process predicates from the multiple metadata ontologies in use today Doublin Core, VCard, Schema.org, etc). Instead WIDOCO makes available a configuration file in which meta-data can be declared to then be included at generation time. This configuration file contains important meta-data such as authors, contributors and their respective affiliations. Considering the number and varied nature of modules in the GloSIS web ontology, it was deemed impractical to maintain a WIDOCO configuration file for each. Such practice would lead to redundancy with the meta-data triples already included in the ontology modules themselves.

A small programme was developed to address the issue above. It inspects the meta-data triples declared in a ontology module, and then produces a specific configuration file for WIDOCO. This programme is included in the GloSIS repository ¹⁵, it is able to identify various predicates from the Dublin Core Terms ontology, plus schema:affiliation and foaf:name. Documenting GloSIS thus becomes a two-step process: first generate the meta-data configuration for WIDOCO and then generate the final HTML documents with WIDOCO itself.

This HTML documentation is also accessible through the W3ID dereferencing mechanism. Making use of content negotiation mappings, the user is presented with the HTML documentation when accessing Glo-SIS resources directly with a web browser. Otherwise,

¹⁵https://github.com/glosis-ld/glosis/tree/master/doc

application access to GloSIS returns the ontology RDF documents.

3.5. Maintenance

GloSIS uses semantic versioning¹⁶ to denote code changes. This means that the numbers have meanings. The goal of that is to communicate to the user what can be expected from the changes that were made. The general convention looks as follows:

MAJOR.MINOR.MICRO

Incrementing the **MICRO** number means that some bugs were fixed but there are no additional concepts and the existing code should still work without changes.

Incrementing the **MINOR** number means that there are some new concepts introduced, or perhaps there was an extension of an existing one.

Finally, incrementing the **MAJOR** means that the project was updated with significant changes, perhaps a new module was introduced, or there were other major changes in class relationships.

Besides versioning, GloSIS also has releases. Each release presents updated code that is usable and tested. The GloSIS repository does have a simple utility python tool to update the version together with version IRI for each module altogether.

Furthermore, GloSIS repository also includes two automation tools enabling the transformation from CSV files to OWL ontology and vice-versa. These tools simplify the maintenance of codelists, which are available as CSV to enable experts to contribute more easily. For more information please refer to the project repository wiki¹⁷

4. Applications of the ontology

This section showcases the use of the GloSIS web ontology to represent and query some exemplary soil datasets. First, this section shows the applicability of the ontology by using it to publish widely known open datasets from Europe and beyond as Linked Data, which are publicly available via the FOODIE endpoint¹⁸. The generation and publication of the linked datasets was carried out using a Linked Data Pipelines tool, developed in the context of different projects (e.g., SIEUSOIL, DEMETER, OPEN IACS), which enables the fetching, preparation, transformation, integration, and publication of linked data in a triplestore¹⁹. In short, the tool requires a mapping configuration file that specifies how the elements in the source dataset should be transformed to elements in the target ontology (in this case GloSIS). For further information about the tool please refer to its repository in GitHub. Next, this section presents some examples for data retrieval using SPARQL queries over data generated and stored based on the GloSIS web ontology. These queries show not only how to retrieve data fromt the original sources, but also how to exploit the linked data. Finally this section introduces a semantic REST API that is built on top of the GloSIS web ontology and facilitates the data exploration. This API allows for different applications to consume easily linked data, without the need to know SPARQL, RDF and other semantic technologies.

4.1. LUCAS 2015 Topsoil dataset

The LUCAS Programme is an area frame statistical survey organised and managed by Eurostat (the Statistical Office of the EU) to monitor changes in land use and land cover, over time across the EU [27]. Since 2006, Eurostat has carried out LUCAS surveys every three years. The surveys are based on the visual assessment of environmental and structural elements of the landscape in georeferenced control points. The points belong to the intersections of a 2 x 2 km regular grid covering the territory of the EU. This results in around 1 million georeferenced points. In every survey, a subsample of these points is selected for the collection of field-based information.

In 2015, the LUCAS survey was carried out in all EU-28 Member States. In total, 27 069 locations were selected for sampling. Samples were eventually collected from 23 902 locations, of which 22,631 were in the EU. Soil samples were collected from a depth of 20*cm* following a common sampling procedure. After the removal of samples that could not be identified, the LUCAS 2015 Soil dataset has 21 859 unique records with soil and agro-environmental data.

¹⁶https://semver.org/

¹⁷https://github.com/glosis-ld/glosis/wiki/UTILITY:-Transform er-Tool

¹⁸https://www.foodie-cloud.org/sparql

¹⁹https://git.man.poznan.pl/stash/projects/DEM/repos/pipelines/browse

The dataset includes the identification code Point_ID of the samples and data of physical and chemical properties for each sample. These properties include: Coarse fragments, clay, silt, sand, pH in CaCl2 and in H2O, Electrical Conductivity, Organic carbon, Carbonates, Phosphorus, total nitrogen, and extractable potassium. Additionally, each sample includes the elevation at which the soil sample was taken, land cover class, land use class, and NUTS codes (levels 0,1,2,3) for the country and location where the sample was taken. The full LUCAS topsoil 2015 dataset was transformed into Linked Data and is available also at FOODIE endpoint, within a knowledge graph with the URI http://w3id.org/glosis/open/LUCAS/topsoildata/.

The following listings present one sample of the dataset represented according to the GloSIS web ontology. Listing 16 presents the Site instance and its geolocation, representing the location of the sample.

Listing 16: LUCAS site data point #26761786

Listing 17 presents the Profile and Profile Element (Layer) instance associated to the site.

Listing 17: LUCAS profile data point #26761786

```
<#profile_26761786> a g_pr:GL_Profile ;
    rdfs:label "Profile for #26761786" ;
    iso28258:Profile.element
        <#layer_26761786> .
<#layer_26761786> a g_lh:GL_Layer ;
    rdfs:label "Layer for #26761786" .
```

Listing 18 presents an observation instance associated to the site.

Listing 18: LUCAS site observations #26761786

```
<#lu_26761786> a g_sp:LandUseClass ;
  rdfs:label "Land use for #26761786" ;
  sosa:hasFeatureOfInterest
        <#site_26761786> ;
```

Listing 19 presents two of the observations instances associated to the layer.

Listing 19: LUCAS site observations #26761786

```
<#phCaCl2_26761786> a g_lh:PH ;
   rdfs:label "pH in CaCl2 for #26761786" ;
   sosa:hasFeatureOfInterest
       <#layer_26761786> ;
   sosa:hasResult <#phCaCl2_value_26761786> ;
   sosa:observedProperty
       g_cl:physioChemicalPropertyCode-pH ;
   sosa:usedProcedure
       g_pd:pHProcedure-pHCaCl2 .
<#phCaCl2_value_26761786> a g_lh:PHValue ;
   rdfs:label "pH in CaCl2 value for
       #26761786";
   qudt:numericValue "4.30"^^xsd:float ;
  qudt:unit unit:PH .
<#ec_26761786> a g_lh:ElectricalConductivity
   rdfs:label "EC for #26761786" ;
   sosa:hasFeatureOfInterest
      <#layer_26761786> ;
   sosa:hasResult <#ec_value_26761786> ;
   sosa:observedProperty
       q_lh:electricalConductivityProperty .
<#ec_value_26761786> a
   g_lh:ElectricalConductivityValue ;
   rdfs:label "EC value for #26761786"
   qudt:numericValue "4.38"^^xsd:float ;
   qudt:unit unit:MilliS-PER-M .
```

4.2. SRDB

The Global soil respiration database (SRDB) is a compilation of field-measured soil respiration (RS, the soil-to-atmosphere CO2 flux) observations. Originally created over a decade ago, its latest version (V5) [26] has restructured and updated the global RS database, including new fields to include ancillary information (e.g., RS measurement time, collar insertion depth, collar area). The updated SRDB-V5 aims to be a data framework for the scientific community to share seasonal to annual field RS measurements, and it provides

opportunities for the biogeochemistry community to better understand the spatial and temporal variability in RS, its components, and the overall carbon cycle. The database is publicly available with a detailed documentation 20 .

Each record in the database includes fields regarding the record metadata, site data, measurement data, annual and seasonal RS fluxes, and ancillary pools and fluxes. For this transformation, we used only a subset of the site data fields, including Latitude, Longitude, Elevation, Soil bulk density, Sand ratio value, Silt ratio value, and Clay ratio value. The SRDB subset was transformed into Linked Data and is also available at FOODIE endpoint, within the knowledge graph with the URI http://w3id.org/glosis/open/srdb/.

The following listings present one sample record of the SRDB dataset represented according to the GloSIS web ontology. Listing 20 presents the Site instance and its geolocation, representing the location of the sample.

Listing 20: SRDB site for study #12211

Listing 21 presents the Profile and Profile Element (Layer) instance associated to the site.

Listing 21: SRDB profile for study #12211

```
<#p_12211_CN-SN-N180> a g_pr:GL_Profile ;
    rdfs:label "Profile for study #12211
        id:CN-SN-N180";
    iso28258:Profile.element
        <#1_12211_CN-SN-N180> .
<#1_12211_CN-SN-N180> a g_lh:GL_Layer ;
    rdfs:label "Layer for study #12211
        id:CN-SN-N180".
```

Listing 22 presents few observation instances associated to the soil layer.

Listing 22: SRDB observations for study #12211

```
<#bd_12211_CN-SN-N180> a
    g_lh:bulkDensityWholeSoil ;
   rdfs:label "Bulk Density for study #12211
       id:CN-SN-N180";
   sosa:hasFeatureOfInterest
      <#1_12211_CN-SN-N180> ;
   sosa:hasResult <#bdv_12211_CN-SN-N180> ;
   sosa:observedProperty
       g_lh:bulkDensityWholeSoilProperty .
<#bdv_12211_CN-SN-N180> a
    g_lh:bulkDensityWholeSoilValue ;
   rdfs:label "BD value for study #12211
       id:CN-SN-N180" ;
   qudt:numericValue "1.3"^^xsd:float ;
  qudt:unit unit:GM-PER-CentiM3 .
<#si_12211_CN-SN-N180> a
    g_lh:ElectricalConductivity ;
   rdfs:label "Silt for study #12211
       id:CN-SN-N180";
   sosa:hasFeatureOfInterest
       <#1_12211_CN-SN-N180> ;
   sosa:hasResult <#siv_12211_CN-SN-N180> ;
   sosa:observedPropertv
       g_cl:physioChemicalPropertyCode-Textsilt
<#siv_12211_CN-SN-N180> a
    g_lh:SiltFractionTextureValue ;
   rdfs:label "Silt value study #12211
       id:CN-SN-N180" ;
   qudt:numericValue "70"^^xsd:float ;
   qudt:unit unit:PERCENT .
```

4.3. The WoSIS RDF service

The World Soil Information Service (WoSIS) is the result of a decade effort towards an harmonised soil observation dataset at the global scale [5]. WoSIS has its core a relational database containing information on more than 200 000 geo-referenced soil profiles, originating from 180 countries different countries. The number of individual soil horizons characterised in this database borders on 900 000, for which almost 6 million individual observation results are recorded. Source datasets are subject to a process of rigorous quality control and harmonisation in order to be added, resulting in a globally consistent dataset, directed at digital soil mapping and environmental application at large scales.

A pilot was conducted to set up a GloSIS-compliant RDF service with WoSIS as data source. This pilot considered in first place ontological alignment. The WoSIS data model follows a substantially different pattern to those found in soil ontologies (*vide* Sec-

²⁰https://github.com/bpbond/srdb

tion 2). For instance, WoSIS does not sport an entity ontologically similar to the GL_Plot class, whereas its profile entity, a handle for the geo-location of a soil investigation, is closer to GL_Site than GL_Profile. The WoSIS data model is also foreign to the O&M pattern, including an attribute entity that can correspond both to the ObservableProperty and Procedure classes in SOSA/SSN. These ontological differences required an *ad hoc* alignment, mapping individual WoSIS attributes to specific GloSIS properties, observations and procedures.

These mappings were encoded in the external schema of the WoSIS relational database as a set of views. These views also perform a transformation to RDF, producing triples expressed in the Turtle language. Listing 23 provides a snipet of one of these views, creating instances of the GL_Profile class. The database primary keys are used to compose a URI for each instance, the PostGIS function ST_AsText is used to obtain the WKT literal matching the GeoS PARQL hasGeometry object property. Listing 24 shows a sample output of this view, including the Turtle URI abbreviations. Similar views were created to produce RDF for soil layers, soil properties, observations, procedures and results.

Listing 23: A view transforming WoSIS profiles into GloSIS compliant RDF.

```
CREATE VIEW rdf.profile AS
SELECT 'wosis_prf:' || p.profile_id || ' a
    glosis_pr:GL_Profile, gsp:Point ;' ||
    CHR(10) ||
         dcterms:isPartOf wosis_ds:' ||
         d.dataset_id || ' ;' || CHR(10) ||
gsp:hasGeometry "' ||
         public.ST_AsText(geom) ||
          '"^^gsp:asWKT .' || CHR(10) ||
          CHR(10) AS rdf,
     p.profile_id,
     d.dataset_id
 FROM wosis.profile p
 LEFT JOIN wosis.dataset_profile d
   ON p.profile_id = d.profile_id
 LEFT JOIN wosis.dataset s
   ON d.dataset_id = s.dataset_id;
```

Listing 24: Sample output of the database view in Listing 23.

```
@prefix glosis_pr:
    <http://w3id.org/glosis/model/profile/> .
@prefix wosis_ds:
    <http://wosis.isric.org/dataset#> .
@prefix wosis_prf:
    <http://wosis.isric.org/profile#> .
wosis_prf:65321 a glosis_pr:GL_Profile,
    gsp:Point :
   dcterms:isPartOf wosis_ds:CU-SOTER ;
   gsp:hasGeometry "POINT (-80.25
       22.81999969482422) "^^gsp:asWKT .
wosis_prf:71979 a glosis_pr:GL_Profile,
    qsp:Point ;
   dcterms:isPartOf wosis_ds:CU-SOTER ;
   gsp:hasGeometry "POINT(-83.83
       22.25) "^^gsp:asWKT .
wosis_prf:71983 a glosis_pr:GL_Profile,
    qsp:Point ;
   dcterms:isPartOf wosis_ds:CU-SOTER ;
   gsp:hasGeometry "POINT(-81.5
       22.75)"^^gsp:asWKT .
```

Meta-data was added with predicates from Dublin Core, VCard and DCat web ontologies.

A set of triples produced by these RDF transformation views were deployed to the Virtuoso triple store, accessible through a SPARQL endpoint ²¹ and the Virtuoso Faceted Browser ²². This pilot RDF service showcases the transformation of a traditional soil observation dataset into a GloSIS-compliant knowledge graph. It exemplifies the geo-location of soil profiles with GeoSPARQL, their composition with soil horizons and respective characterisation with observations of physio-chemical properties.

4.4. Data discovery and access

This section presents two different approaches to discover and access data represented according to the GloSIS web ontology (as from the examples presented in the previous sections). First, the section introduces a set of exemplary SPARQL/GeoSPARQL queries that provide guidance on the interaction with a triple store serving GloSIS-compliant linked data. Then, the section presents an example REST API that allows simplified programmatic access to such data, abstracting all the details on how data is represented, or how to interact with semantic data via SPARQL queries.

²¹https://virtuoso.isric.org/sparql/

²²https://virtuoso.isric.org/fct/

A key advantage of producing and publishing GloSIScompliant linked data is the possibility to access soilrelated data from different sources in an integrated manner, as well as to discover and establish links between them, and with other relevant open datasets available in the Linked Open Data (LOD) cloud, e.g., FADN, NUTS, AGROVOC, etc.

4.4.1. SPARQL queries

The GloSIS repository wiki includes 4 exemplary queries, which can be tried out against the LUCAS dataset described in Section 4.1.

The first query²³ retrieves the average value for the total nitrogen soil property in the top soil of a certain spatial area. Starting from the glosis lh:Nitro genTotal observation, the query identifies the related result, layer, soil profile and respective geometries. FILTER clauses are then used to restrain the selection to soil layers above 30 cm depth that are part of profiles within a geodesic bounding box. Finally, the AVG operator is employed to obtain the average nitrogen value.

The second query²⁴ exemplifies the benefits of linked data, and the rich axiomatisation of the GloSIS web ontology. The query retrieves the average value for the pH soil property, measured using a specific procedure in the top soil of a certain NUTS region. Similar to previous query, it starts by retrieving the values of PH observations (glosis_lh:PH), but it retrieves only those measured using specific procedure, namely in a soil/water solution (glosis_proc:pHProcedure-pHH2 Θ).

Then, the query retrieves the site location where the observations were measured, and filters the result to include only those taken in Poland. The last part requires to retrieve first, in a subquery, the geometry of Poland from the NUTS dataset.

The third query²⁵ exemplifies the benefits of code lists and semantic inferencing. The query retrieves the total number of survey points (from LUCAS) over land use with specific type/supertype (e.g., PRIMARY SECTOR) that have nitrogen total higher than certain threshold (e.g, 2). The query leverages the taxonomic relationships in the code list for land use (used in LU-CAS) to retrieve observations with land use type in any level under the one specified by the user.

Finally, the forth query²⁶ exemplifies even further the benefits of linked data, and particularly how the GloSIS web ontology provides the basis to enable an integrated access to multiple soil data sources available in different triplestores. The federated query retrieves NitrogenTotal observations, which have value over the specified threshold, from two different endpoints (FOODIE and ISRIC), and return them in an integrated result set.

4.4.2. Semantic REST API

Although, the native language to access the RDF data generated based on the model is SPAROL, in order to facilitate the access and consumption of data by potential services/applications, a REST API is created. The REST API returns simple JSON data, which is one of the most popular formats used by Web services to produce/consume data. The API is implemented using GRLC²⁷ that translates SPARQL queries stored in a Git repository²⁸ to a REST API on the fly.

Hence, using as starting point the SPARQL from previous section, we created the following API methods:

- /avg_nitro_for_geo retrieves the average NitrogenTotal value in a specific geospatial region. The input parameter is the geospatial region of interest, expressed in Well-Known Text (WKT) OGC standard format.
- /avg_physioChemical_property_for
- fied physioChemical soil property, in a specified NUTS region code. The input parameters are the NUTS code (e.g., PL, PL41, LT, NO), and the physioChemical soil property, which can be selected from the predefined list of possible types coming from the GloSIS web ontology.
- /avg physioChemical property for _geo - same as the previous endpoint, but instead of having as input a NUTS region code, it expects the geospatial region of interest, expressed in WKT format.
- /avg_physioChemical_property _procedure_for_NUTS - retrieves the average value for a specified physioChemical soil property, measured using a specified procedure,

²³https://github.com/glosis-ld/glosis/wiki/Example-SPARQL-q ueries#querv-1

²⁴https://github.com/glosis-ld/glosis/wiki/Example-SPARQL-q ueries#query-2

²⁵https://github.com/glosis-ld/glosis/wiki/Example-SPARQL-q ueries#query-3

²⁶https://github.com/glosis-ld/glosis/wiki/Example-SPARQL-q ueries#query-4

²⁷ http://grlc.io

²⁸https://grlc-dpi-enabler-demeter.apps.paas-dev.psnc.pl/apigit/glosis-ld/api

in a specified NUTS region code. The input parameters are the NUTS code, the physioChemical soil property, which can be selected from the predefined list of possible types coming from the GloSIS web ontology, and the procedure used for the measurement. This procedure also comes from the GloSIS web ontology, and the available options can be retrieved using the physioChemical_procedures method.

- /federated_soil_observations_for _property - retrieve observations for a specified physioChemical soil property that have a value over a specified threshold (e.g., 2) from multiple data sources (foodie and isric). The input parameters are the threshold number, and the physioChemical soil property, which can be selected from the predefined list of possible types coming from the GloSIS web ontology.
- /physioChemical_procedures retrieves the procedures available in the GloSIS ontology for a specified physioChemical soil property. The input is the physioChemical soil property, which can be selected from the predefined list of possible types coming from the GloSIS web ontology.
- /total_survey_points_lu_prop _value - retrieves the total number of survey points, for a specified physioChemical soil property with value over a specified threshold (e.g. 2), measured in a land use of specified type (e.g., AGRICULTURE, FORESTRY, 'PRI-MARY SECTOR', etc.).

5. Future Work

5.1. Ontological extensions

As it stands, the ontology currently spans soil data exchange in the same breadth as previous initiatives. Focus rests primarily with soil investigations conducted on the field, including the collection of physical samples later to be analysed with wet chemistry methods in a laboratory. There are though advancements in the domain that beg for consideration in a soil data ontology.

Modern instruments allow the collection of high resolution reflectance spectra from soil samples, an activity known as soil proximal sensing. From these spectra estimates of physio-chemical properties can be obtained by statistical models, with relatively high accuracy [52]. Soil spectroscopy instruments are also becoming increasingly relevant in field work, by avoiding expensive activities of sample transport and laboratory analysis [9]. The SOSA ontology already contains assets (such as the Instrument class) providing a base framework to extend the GloSIS web ontology to proximal sensing. But further investigation is necessary on how best to encode reflectance spectra in a Semantic Web paradigm and reference statistical models.

Another field under active research is the estimation and inventory of measurement uncertainty. Such information is traditionally absent from soil data sources, even though uncertainties stemming from field work and laboratory procedures are known to be relevant [30]. In downstream activities relying heavily on soil data, such as digital soil mapping, and further into decision support, measurement uncertainty is capital in conveying an accurate characterisation and fidelity of resulting products. Since neither O&M nor SOSA consider measurement uncertainty, this remains an open field of research.

Finally a note on soil classification systems. The GloSIS web ontology proposes a completely liberal approach, providing simple text data properties without supporting controlled content. The user can therefore use any classification system and even combine various systems. While there are merits to this approach, an alternative pattern with controlled content can be argued for. The World Resource Base of soil resources (WRB) would be the obvious choice for such content, as the only soil classification/description system developed for the world as a whole. However, the WRB system poses its own set of challenges. On overage, it is updated every 5 years, without backwards compatibility. Therefore a soil classified as Vertisol in the 2015 edition might be in a different class in the 2014 edition, yet another still in the 2007 edition and so forth. The INSPIRE Soil Theme opted for the 2007 edition of the WRB (currently legally binding), essentially deterring classification with later versions. In order for a system such as the WRB to be adopted as controlled content, a different evolution paradigm is necessary, taking into account the requirements of digital data exchange. Engagement with the WRB work group of the International Union of Soil Scientists (IUSS) towards this end is indispensable.

5.2. Operational improvements

A future goal is to use the transformer tool as a component in Continuous Integration (CI) and Con-

tinuous Delivery (CD). That would allow to automatically re-generate and deploy a new version of the ontology each time a change to the code-lists or procedures is recorded in the supporting spreadsheets. This future improvement can also include automation of other modules, which would allow making changes to the whole ontology content by contributors not familiar with RDF languages.

Also facilitating the use of the ontology is the set up of an on-line browsing service. This can be particularly worthwhile for the use of code-lists, that are somewhat extensive. Since code-lists are encoded with SKOS, some obvious options open in this regard. SKOSMOS [48] is a web application for the publication of controlled vocabularies based on SKOS providing powerful navigation functionalities. An alternative is the ONKI web service [49], a large platform that allows free upload of SKOS-based vocabularies. ONKI automatically provides APIs and web widgets for the resources uploaded.

5.3. Human Factors and Education

The GloSIS web ontology is one further step in a long lineage of soil ontologies. While it presents clear advances in content and format (not the least by embracing the Semantic Web) by themselves these do not guarantee its complete success. Previous efforts did not always manage to fully engage the soil data provision community, and those that did so were invariably legally enforced. It is therefore capital to keep human factors of ontology use in consideration.

The CI/CD mechanism described above is one step in that direction, by facilitating the dialogue between computer scientists and soil scientists (likely unfamiliar with the innards of the Semantic Web). Providing a simple file format mirroring the actual ontology can be critical to engage and involve domain experts.

To further facilitate engagement with the wider community of soil scientists and soil data provision institutions the establishment of an "Ontology Steering Committee" (OSC) can be decisive. This body could mirror the governance paradigm employed in Open Source projects [17, 41], an assembly of computer scientists and soil scientists collectively guiding ontology development. The actual structure and rules of such body is beyond the scope of this manuscript, however, other concepts from the Open Source community, such as "Request For Change" [8], can provide the necessary templates. Towards this end, engagement with organisations such as the soil standards working group of the IUSS, or the Soil Ontology and Informatics Cluster of ESIP ²⁹ can be paramount

[12] points to ontology as one of the remaining gaps in data science research and education. Its absence is understood to compromise most stages of the research process, starting with data collection and on to the rigour of outcome. However, ontologies and the Semantic Web in general have already been applied in the educational context to a large swathe of domains [25]. The introduction of soil ontology to soil science and soil data curriculae appear therefore as a natural development. With its extensive code-lists and standards based lineage, GloSIS is a strong candidate for practical application in education. Such development would not only render the use of ontologies commonplace, but also train a new generation of soil scientists themselves capable of evolving ontology in their domain.

Glossary

- Domain model: a formal representation of a knowledge domain with concepts, relationships, data types, individuals, rules and in some cases behaviour. A domain model is usually expressed through a modelling or knowledge representation language such as UML or OWL.
- Data model: an abstraction meant to structure data. It uses formalisations such as objects, relations, entities, attributes, or tables. A data model is often a logical or physical implementation of a domain model. The term "logical domain model" is used to signify a semantic data representation, akin to the "domain model" concept.
- **Ontology**: sub-discipline of Metaphysics concerned with existence and the nature of reality.
- ontology: an abstract asset created by applying Ontology principles to a Computer or Information Science context. A formal representation and definition of the categories, properties and relations that substantiate a domain of discourse.
- Web ontology: a domain model expressed with Semantic Web standards, particularly the OWL.
- FeatureOfInterest: A concept common to O&M and SOSA, representing a thing whose property is being estimated or calculated in the course of an observation to arrive at a result.

²⁹https://www.esipfed.org/get-involved/collaborate/soil

- SamplingFeature: A core concept of O&M, acknowledging the common need to sample the ultimate feature of interest before a measurement can be obtained. Measuring station, specimen, transect, section, are examples of sampling features.
- Sample: A concept found in SOSA and other standards representing a subset or an extract from a feature of interest on which an observation is performed. Typically necessary when observations of the feature of interest *in situ* are not possible.
- Spatial data type: a data type expressed with geographic or cartographic coordinates, meant to represent points, lines or areas on the surface of the Earth.
- Spatial object: a physical or concrete entity that may be sited (or at least delimited) on the surface of the Earth.
- Spatial object type: class of spatial objects having common characteristics. It may be also referred as spatial object class.

Acknowledgements

The work in this paper has been supported by and partially carried out in the scope of the SIEUSOIL and EJP SOIL projects and by ISRIC – World Soil Information. EJP SOIL and SIEUSOIL has received funding from the European Union's Horizon 2020 research and innovation programme. The EJP SOIL Grant agreement No is 862695, the SIEUSOIL Grant agreement No is 818346. ISRIC – World Soil Information supports the soil community with soil, soil data, soil data exchange standard development to support soil data, information and knowledge provisioning at global, national and sub-national levels for application into sustainable management of soil and land.

References

[1] Banwart, S., Black, H., Cai, Z., Gicheru, P., Joosten, H., Victoria, R., Milne, E., Noellemeyer, E., Pascual, U., Nziguheba, G., Vargas, R., Bationo, A., Buschiazzo, D., de Brogniez, D., Melillo, J., Richter, D., Termansen, M., van Noordwijk, M., Goverse, T., Ballabio, C., Bhattacharyya, T., Goldhaber, M., Nikolaidis, N., Zhao, Y., Funk, R., Duffy, C., Pan, G., la Scala, N., Gottschalk, P., Batjes, N., Six, J., van Wesemael, B., Stocking, M., Bampa, F., Bernoux, M., Feller, C., Lemanceau, P., and Montanarella, L. (2014). Benefits of soil carbon: report on the outcomes of an international scientific committee on problems of the environment rapid assessment workshop. *Carbon Management*, 5(2):185–192.

- [2] Barnes, M. (2015). Aichi targets: Protect biodiversity, not just area. *Nature*, 526(7572):195–195.
- [3] Batjes, N., Kempen, B., and van Egmond, F. (2019). Tier 1 and Tier 2 data in the context of the federated Global Soil Information System (GLOSIS). Technical Report 2019/01, ISRIC - World Soil Information.
- [4] Batjes, N. H., Ribeiro, E., and Van Oostrum, A. (2020a). Standardised soil profile data to support global mapping and modelling (wosis snapshot 2019). *Earth System Science Data*, 12(1):299–320.
- [5] Batjes, N. H., Ribeiro, E., and Van Oostrum, A. (2020b). Standardised soil profile data to support global mapping and modelling (wosis snapshot 2019). *Earth System Science Data*, 12(1):299–320.
- [6] Borrelli, P., Robinson, D. A., Fleischer, L. R., Lugato, E., Ballabio, C., Alewell, C., Meusburger, K., Modugno, S., Schütt, B., Ferro, V., Bagarello, V., Oost, K. V., Montanarella, L., and Panagos, P. (2017). An assessment of the global impact of 21st century land use change on soil erosion. *Nature Communications*, 8(1):2013.
- [7] Bouma, J. (2015). Engaging soil science in transdisciplinary research facing "wicked" problems in the information society. *Soil Sci. Soc. Am. J.*, 79(2):454–458.
- [8] Canfora, G. and Cerulo, L. (2005). Impact analysis by mining software and change request repositories. In 11th IEEE International Software Metrics Symposium (METRICS'05), pages 9–pp. IEEE.
- [9] Chang, C.-W., Laird, D. A., Mausbach, M. J., and Hurburgh, C. R. (2001). Near-infrared reflectance spectroscopy-principal components regression analyses of soil properties. *Soil Science Society of America Journal*, 65(2):480–490.
- [10] Cox, S. (2011a). Observations and measurements-xml implementation. version 2.0. Technical report.
- [11] Cox, S. (2011b). OGC Abstract Specification Geographic information — Observations and measurements. Technical report, Open Geospatial Consortium.
- [12] Daniel, B. K. (2019). Big data and data science: A critical review of issues for educational research. *British Journal of Educational Technology*, 50(1):101–113.
- [13] Desa, U. (2018). World urbanization prospects 2018. United Nations Department for Economic and Social Affiars.
- [14] FAO, IFAD, UNICEF, WFP, and WHO (2018). The state of food security and nutrition in the world 2018. building climate resilience for food security and nutrition. Report, FAO.
- [15] FAO and ITPS (2015). Status of the world's soil resources (swsr) - main report. Report, Food and Agriculture Organization of the United Nations and Intergovernmental Technical Panel on Soils.
- [16] Garijo, D. (2017). Widoco: a wizard for documenting ontologies. In *International Semantic Web Conference*, pages 94–102. Springer.
- [17] German, D. M. (2003). The gnome project: a case study of open source, global software development. *Software Process: Improvement and Practice*, 8(4):201–215.
- [18] Gomez-Perez, A. and Suárez-Figueroa, M. C. (2009). Neon methodology for building ontology networks: a scenario-based methodology.
- [19] IPBES (2019). Global assessment report on biodiversity and ecosystem services of the intergovernmental science- policy platform on biodiversity and ecosystem services. e. s. brondizio, j. settele, s. díaz, and h. t. ngo (editors). Report, IPBES.

- [20] ISO 19136:2007 (2007). Geographic information Geography Markup Language (GML). Standard, International Organization for Standardization, Geneva, CH.
- [21] ISO 19156:2011 (2011). Geographic information Observations and measurements. Standard, International Organization for Standardization, Geneva, CH.
- [22] ISO 28258:2013 (2013). Soil quality Digital exchange of soil-related data. Standard, International Organization for Standardization, Geneva, CH.
- [23] Jahn, R., Blume, H., Asio, V., Spaargaren, O., and Schad, P. (2006). *Guidelines for soil description*. FAO.
- [24] Janowicz, K., Haller, A., Cox, S. J., Le Phuoc, D., and Lefrançois, M. (2019). Sosa: A lightweight ontology for sensors, observations, samples, and actuators. *Journal of Web Semantics*, 56:1–10.
- [25] Jensen, J. (2019). A systematic literature review of the use of semantic web technologies in formal education. *British Journal* of Educational Technology, 50(2):505–517.
- [26] Jian, J., Vargas, R., Anderson-Teixeira, K., Stell, E., Herrmann, V., Horn, M., Kholod, N., Manzon, J., Marchesi, R., Paredes, D., et al. (2021). A restructured and updated global soil respiration database (srdb-v5). *Earth System Science Data*, 13(2):255–267.
- [27] Jones, A., Fernandez-Ugalde, O., and Scarpa, S. (2020). Lucas 2015 topsoil survey. presentation of dataset and results, eur 30332 en, publications office of the european union.
- [28] Kopittke, P. M., Menzies, N. W., Wang, P., McKenna, B. A., and Lombi, E. (2019). Soil and the intensification of agriculture for global food security. *Environment international*, 132:105078.
- [29] Leenaars, J., Van Oostrum, A., and Ruiperez, M. (2014). Africa Soil Profiles Database - Version 1.2. Technical report, ISRIC -World Soil Information.
- [30] Libohova, Z., Seybold, C., Adhikari, K., Wills, S., Beaudette, D., Peaslee, S., Lindbo, D., and Owens, P. (2019). The anatomy of uncertainty for soil ph measurements and predictions: Implications for modellers and practitioners. *European journal of soil science*, 70(1):185–199.
- [31] Lohmann, S., Link, V., Marbach, E., and Negru, S. (2014). Webvowl: Web-based visualization of ontologies. In *International Conference on Knowledge Engineering and Knowledge Management*, pages 154–158. Springer.
- [32] Milne, J., Clayden, B., Singleton, P., and Wilson, A. (1995). *New Zealand Soil Description Handbook*. Manaaki Whenua Digital Library, revised edition.
- [33] Nations, U. (2019). World population prospects 2019. Vol (ST/ESA/SE. A/424) Department of Economic and Social Affairs: Population Division.
- [34] of the United Nations. Land, A. O. and Division, W. D. (1993). Global and national soils and terrain digital databases (SOTER): Procedures manual, volume 74. Food & Agriculture Org.
- [35] OGC 16-088r1 (2016). OGC Soil Data Interoperability Experiment. Engineering report, Open Geospatial Consortium.
- [36] Oldeman, L. and Van Engelen, V. (1993). A world soils and terrain digital database (soter) – an improved assessment of land resources. *Geoderma*, 60(1-4):309–325.
- [37] on Soil, N. C., (Australia), T., and Publishing, C. (2009). Australian soil and land survey field handbook. Number 1. CSIRO PUBLISHING, third edition.
- [38] Partnership, G. S. (2017a). Plan of action for pillar five of the global soil partnership. Technical report, GSP - Global Soil Partnership.

- [39] Partnership, G. S. (2017b). Plan of action for pillar four of the global soil partnership. Technical report, GSP - Global Soil Partnership.
- [40] Ramankutty, N., Mehrabi, Z., Waha, K., Jarvis, L., Kremen, C., Herrero, M., and Rieseberg, L. H. (2018). Trends in global agricultural land use: implications for environmental health and food security. *Annual review of plant biology*, 69:789–815.
- [41] Riehle, D. (2011). Controlling and steering open source projects. *Computer*, 44(07):93–96.
- [42] Schoeneberger, P. J., Wysocki, D. A., and Benham, E. C. (2012). *Field book for describing and sampling soils*. Government Printing Office.
- [43] Sen, M. and Duffy, T. (2005). Geosciml: development of a generic geoscience markup language. *Computers & geosciences*, 31(9):1095–1103.
- [44] Simons, B., Wilson, P., Ritchie, A., and Cox, S. (2013). ANZ-SoilML: an Australian-New Zealand standard for exchange of soil data. In *EGU General Assembly Conference Abstracts*, pages EGU2013–6802.
- [45] Soil, I. T. W. G. (2013). D2.8.iii.3 inspire data specification on soil – draft guidelines. Standard, European Commission Joint Research Centre.
- [46] Soussana, J.-F., Lutfalla, S., Ehrhardt, F., Rosenstock, T., Lamanna, C., Havlík, P., Richards, M., Wollenberg, E., Chotte, J.-L., Torquebiau, E., Ciais, P., Smith, P., and Lal, R. (2017). Matching policy and science: Rationale for the '4 per 1000 - soils for food security and climate' initiative. *Soil and Tillage Research.*
- [47] Springmann, M., Clark, M., Mason-D'Croz, D., Wiebe, K., Bodirsky, B. L., Lassaletta, L., de Vries, W., Vermeulen, S. J., Herrero, M., Carlson, K. M., Jonell, M., Troell, M., DeClerck, F., Gordon, L. J., Zurayk, R., Scarborough, P., Rayner, M., Loken, B., Fanzo, J., Godfray, H. C. J., Tilman, D., Rockström, J., and Willett, W. (2018). Options for keeping the food system within environmental limits. *Nature*.
- [48] Suominen, O., Ylikotila, H., Pessala, S., Lappalainen, M., Frosterus, M., Tuominen, J., Baker, T., Caracciolo, C., and Retterath, A. (2015). Publishing skos vocabularies with skosmos. *Manuscript submitted for review*.
- [49] Tuominen, J., Frosterus, M., Viljanen, K., and Hyvönen, E. (2009). Onki skos server for publishing and utilizing skos vocabularies and ontologies as services. In *European Semantic Web Conference*, pages 768–780. Springer.
- [50] UNEP (2012). The benefits of soil carbon managing soils for multiple, economic, societal and environmental benefits, pages 19–33. United Nations Environmental Programme, Nairobi.
- [51] van der Esch, S., Brink, B. t., Stehfest, E., Bakkenes, M., Sewell, A., Bouwman, A., Meijer, J., Westhoek, H., and van den Berg, M. (2017). Exploring future changes in land use and land condition and the impacts on food, water, climate change and biodiversity: Scenarios for the unccd global land outlook. Report, UNCCD.
- [52] Viscarra Rossel, R., Adamchuk, V., Sudduth, K., McKenzie, N., and Lobsey, C. (2011). Chapter five - proximal soil sensing: An effective approach for soil measurements in space and time. In Sparks, D. L., editor, *Advances in Agronomy*, volume 113 of *Advances in Agronomy*, pages 243–291. Academic Press.
- [53] WOCAT (2007). Where the land is greener: Case studies and analysis of soil and water conservation initiatives worldwide. CTA, UNEP, FAO and CDE, Berne.

[54] Řezník, T. and Schleidt, K. (2020). Data Model Development for the Global Soil Information System (GloSIS). Technical report, GSP - Global Soil Partnership.